Draft Environment and Social Impact Assessment

Project Number: 55205-001

29 April 2022

Lao PDR: Monsoon Wind Power Project

Part 20: Appendix F (part 6)

Prepared by Impact Energy Asia Development Limited (IEAD) for the Asian Development Bank.

This draft environment and social impact assessment is a document of the borrower. The views expressed herein do not necessarily represent those of ADB's Board of Directors, Management, or staff, and may be preliminary in nature. Your attention is directed to the "terms of use" section of ADB's website.

In preparing any country program or strategy, financing any project, or by making any designation of or reference to a particular territory or geographic area in this document, the Asian Development Bank does not intend to make any judgments as to the legal or other status of any territory or area.





Monsoon Wind Power Project, Sekong and Attapeu Provinces, Lao PDR

Environmental and Social Impact Assessment

29 April 2022

Project No.: 0598121



Document details	
Document title	Monsoon Wind Power Project, Sekong and Attapeu Provinces, Lao PDR
Document subtitle	Environmental and Social Impact Assessment
Project No.	0598121
Date	29 April 2022
Version	2.0
Author	Aurora Finiguerra, Cheryl Ng, Elaine Wong, Hoa Tran, Jacopo Ventura, Mingkwan Naewjampa, Shubhankar Khare, Tirapon Premchitt, Winee Tammaruk
Client Name	Impact Energy Asia Development Limited (IEAD)

Document history

				ERM approval	to issue	
Version	Revision	Author	Reviewed by	Name	Date	Comments
1	1.1	As above	Kamonthip Ma-Oon, Sabrina Genter, Les Hatton, George Chatzigiannidis, Simone Poli, Aniket Jalgaonkar	Kamonthip Ma-Oon	18-02-22	Draft to IEAD
1	1.2	As above	As above	Kamonthip Ma-Oon	25-02-22	Draft to IEAD
1	1.3	As above	As above	Kamonthip Ma-Oon	23-03-22	Draft to IEAD and ADB
1	1.4	As above	As above	Kamonthip Ma-Oon	30-03-22	Draft to IEAD and ADB
1	1.4	As above	As above	Kamonthip Ma-Oon	21-04-22	Draft to IEAD and ADB
2	2.1	As above	As above	Kamonthip Ma-Oon	29-04-22	Final ESIA Report

www.erm.com Version: 2.0 Project No.: 0598121 Client: Impact Energy Asia Development Limited (IEAD)

APPENDIX F	BIODIVERSITY BASELINE SURVEY REPORTS	

Project No.: 0598121

Annex 3a. List of herpetofauna (reptile) records from the survey area

1			Local Name		IUCN		Su	rvey bi	ock			Survey	season	
ı	Common Name	Family and Scientific Name		Recorded by	Redist	581	582	583	584	5845	Abundance	Wet	Dry	Comments
t		LIZARDS								-				
t		Anguidae												
t		Dopasia sokolovi	Ngou din	Recorded by other team member	LC				1		2	X		2nd record of Laps
†		Agamidae	1900						1					
t	lyard	Acanthosaura nataliae	Katang Phoo		LC	2		2	2	1	2	×	x	
-	izard	Acanthosaura prasina	Katang	Recorded by other team member	7			1	1		2	×		First record of Laos!
Ť		Pseudocalotes ziegleri			DD			1			1	×		2nd record of Laos!
t		Pseudocalotes versicolor			LC	4	1	1			4	×	×	The state of the s
t		Scincidae				-							-	
t		Sphenomorphus unid						1				×		
t		Scincella unid					1	1				×		
Ť		Scincella unid		Observed only			-	1				X		
t		Plestiodon quadrilineatus		Recorded by other teams.	LC	1		-			1	X		First record of Laos? (needs to be confirmed)
t		Gekkonidae		Treatment of the same	- 44	_		_	-		-			THE TELEVISION OF SHOOT DIRECTOR OF SHOOT SHOOT
t		Cyrtodactylus pseudoquadrivirgat	125		LC	2	1	2	3		2	X.	x	
+		SNAKES	T			-	1		1		-	-	-	
t		Colubridae					_							- V
t		Pseudoxenodon macrops	t		LC	_			1			×		
4		Lycodon ruhstrati abditus			LC			1	-			X		
t		Hebius boulengeri		Found death in stream	LC	_	_	1		_		×		
1		Hebius annamensis		Found death in stream	DD	_	_	1		_		X		
t		Rhabdophis chrysargos		Recorded by other team member	LC	_	1	- 4	_	_		×		
		5lbynophis collaris		Recorded by other team member	LC	_		1	-	_		×		
+		Elaphe taeniura		Recorded by other team member	u	-	-	1	1	1		×	_	
+				necorded by other team member		-	-	-	1	1		^	_	
+		Pareidae				-	-	-	-	-		-		
4		Pareas formosensis			LC	-	-	1	1	-		X	_	
+		Xenodermidae				-		-	-	-				
1		Fimbrios klossi		Recorded by other team member	LC	_	_	-	1	-		X		
+	-	Pseudaspididae				-	-	-	-	-				
L		Psammodynastes pulverulentus		Recorded by other team member	LC	-	1	-	2	1		X	X	
1		Viperidae												
1		Trimeresurus vogeli	Ngou Khiew		LC	2	-	1	2	1	2	X	X	
	Vhite Lipped Pit Viper	Trimeresurus of albolabris	Ngou Khiew						2			X		Species complex
		Protobothrops mucrosquamatus			LC	1		_	2	1		X	X	Not rare according to locals, fairly common.
1		Elaphidae						_						
F	ted River Krist	Bungarus slowinskii	Ngou Tham than noy	Found death on road, killed by locals.	VU		1					X		
1		Elapidae						-						
-	ing Cobra	Ophiophagus hannah	Ngou Chong Ang	Village report only	VU		X	X	X					Not on the map
5	pitting Cobra	Naja siamensis	Ngou hao	Village report only	VU		X	X	X	X				Not on the map, only confident report
1		Pythonidae			43554									WWW. 14
ŧ	iurmese Python	Python bivittatus	Ngou Learn	Village report only	VU		X	X	X	X				Not on the map, only confident report
1		Testudinidae		(1)										
	longated Tortoise	Indotestudo elongato	Tao Phek	Village report only	EN	X	X	X						Not on the map
1	repressed Tortoise	Manauria Impressa	Tao Deuay		VU	X	X	X	X				×	Not on the map, its carapace was seen in village
1		Geoemynidae	Electronic Control			1000	100						100	
×	eeled Box Turtle	Cuora mouhatil	Tao	Village report only	EN		X	X	X				- A	Not on the map
1	All Control of the Walter	Trionychidae	107.5	200	0.000		11/07	100						201 - 5 (MMX - 1/1 lb/)
1	slatic soft-shell Turtle	Amyda cartilogenea	Pa Fa Ong		VU			X	X					W
5	hinese saft-shell Turtl	Peladiscus sinensis	Pa Fa Ong Chin		VU	X	X	107					×	It was found by local villager of Ban Dak Dom

Annex 3b. List of herpetofauna (amphibian) records from the survey area

					IUCN		S	urvey b	lock		Survey	seaton		
	Common Name	Scientific Name	Local Name	Recorded by	Redlist	SB1	582	583	584	5845	Wet	Dry	Abundance	Comments
		Bufonidae												
1		Duttaphrynus melanosticus			LC					1	×			Very common in open/ disturbed area. Dakcheung t
2		Ingerophrynus galeatus			LC			1	2		×		2	
		Ranidae												
3		Odorrana morafkai			LC	5	5	5	5	2	×		5	
4		Odorrana banaorum			LC	3	3	3	4		×		4	
5		Odorrana khalam			LC	1					×		1	
6		Odorrana absita			LC			1			×		I.	1
7		Odorrana sp.						1			×		1	With green on limbs
8		Papurana milleti			LC		88	2	3 5	2	- X		4	CONTRACTOR SECURDARY
9		Papurana attigua			LC	1 2	3		3 2	1	- X		3	
10		Sylvirana montosa			LC				1		я.	× .		
11		Amolops spinapectoralis			LC			3			×		2	First record of Laos! Found only locally.
		Dicroglossidae												
12		Fejervarya limnocharis			LC					1	×	N.	4	Abundant in disturbed areas.
13		Quasipaa sp.									×			Undescribed species
14		Limnonectes of taylori			LC		1.5	1			×	×		- Committee of the comm
15		Limnonectes kiziriani			LC			1			K	× .		
16		Limnonectes poilani			LC						×			First record of Laos!
17		Spiny torrent			0.00			3	4	2	111111111111111111111111111111111111111	- 8	4	. In 1930 1 630 200 (103 740 500)
		Megophryidae												
18		Ophryophryne hansi			DD	4	3	4	5	1	×		4	Common along forest streams
19		Ophryophryne pollani			10.00			1			×			- CSWAD-COUNTRACTION TO NOTE
20		Leptobrachella firthi				2					×			First record of Laos!
21		Leptobrachella unid.									×			
22		Brachytarsophrys intermedia		Found by local people	LC		2				×			Near Dakchung township
23		Xenophrys of maosonensis					3		5		×		4	Undescribed species
		Microhylidae												
24		Microhyla berdmorei						_			*			
25		Microhyla butleri									×			Only found in open disturbed area
26		Microbyla heymonsi									×			Only found in open disturbed area
27		Micryletta sp.						1			*			Only found in open disturbed area
28		Nanohyla marmorata			LC	1		2	4	1	×			matuseutili atautitatika atauti
29		Nanohyla nanapollexa		Just observed	DD	1					×			

	Rhacophoridae									
30	Raorchestes sp.				1			×		
31	Kurixalus baliogaster	LC	1		1	3	2	×		More common at open areas
32	Kurixalus odontotarsus	LC				5	1	×		Locally distributed
33 Serrate Frille	d Treefrog Kurixalus of gryllus	VU				1		×	1	Seems rare
34	Zhangixalus feae	LC	1		1			×	2	Section Control In
35	Rhacophorus robertingeri	LC	3		3		1	*	4	
36	Rhacophorus sp nov			1				×		Undescribed species. Found in open area
37	Theloderma gordoni	LC				1		×		
38	Theloderma truongsonensis	DD				1		ж		First record of Laos!
39	Gracixalus supercornutus	NT	1			2		к		Locally fairly abundant e.g northern Phou Koungking
40	Polypedates megachephalus							×		Common species of open and disturbed habitats,
41	Polypedates impresus			1	1			×		
42	Polypedates sp.?			1				×		Unusual red coloration, appears overall different
Vi	Remarks: Abundance: 1. Rare/Low = 1; 2. Occasional	= 2-5; 3. Frequent =5-10; 4. Co	mmon =	10-20; 5	Abun	dant >2	0		1	

Annex 4. Photos of some other wildlife species from the survey area



4a. Dopasia sokolovi (second record of Laos) from SB3



4b. Feeding site of Pangolins (Chinese Pangolin)



4c. Claw marks of Bears on tree trunk (Sun Bear) from SB5



4d. Bat sp. from SB3



4e. Gymnure sp. from SB5



4f. Sokolov's Grass Lizard from SB3 (second record of Laos)

Annex 5. Photos of some forest landscape and structures from the survey area




Survey block #1 (Southern Annamite)




Survey block #2 (Southern Annamite)



Survey block #3 (Phou Koungking East)



Survey block #4 (Phou Koungking West)



Survey block #5 (Phou Yai)

Annex 6. Waypoints for important (key and GT species) records

2		250		En	demism Spe	cies		UT	М	Alt
3	Group and Family	Species	GT	First Reccord	Second Reccord	New SP Candidat	Survey	x	Y	(m a.s.l
4	Pentaphylacaceae	Adinandra integerrima T.Anderson ex Dyer		X			4/2	728974	1712562	- Land
5	Pentaphylacaceae	Adinandra integerrima T.Anderson ex Dyer		x			4/3	729218	1712797	
6	Pentaphylacaceae	Adinandra integerrima T.Anderson ex Dyer		×			4/4	730017	1712249	
7	Pentaphylacaceae	Adinandra integerrima T.Anderson ex Dyer		x			4/5	730445	1712019	
8	Pentaphylacaceae	Adinandra integerrima T.Anderson ex Dyer		x			4/6	731205	1712548	
9	Lauraceae	Alseodaphne bidoupensis Yahara		x			2/1	750740	1722688	
	Lauraceae	Alseodaphne bidoupensis Yahara		×			2/3	751025	1722672	
11	Marattiaceae	Angiopteris wangii Ching		x			2/6	752943	1720599	
	Icacinaceae	Apodytes dimidiata EMey, ex Arn.		x			3/1	734837	1712290	
100	Icacinaceae	Apodytes dimidiata E.Mey. ex Aru.		x			3/2	735209	1712032	
250	Icacinaceae	Apodytes dimidiata E.Mey. ex Arn.		x			3/3	735792	1712515	
15	Primulaceae	Ardisia gracilenta C.M.Hu & J.E.Vidal		x			3/2	735209	1712032	
	Primulaceae	Ardisia gracilenta C.M.Hu & J.E.Vidal		×			3/3	735792	1712515	
950	Primulaceae	Ardisia gracilenta C.M.Hu & J.E.Vidal		x			3/4	731614	1712736	
18	Primulaceae	Ardisia gracilenta C.M.Hu & J.E.Vidal		x			4/2	728974	1712562	
975	Primulaceae	Ardisia gracilenta C.M.Hu & J.E.Vidal		x			4/4	730017	1712249	
703	Primulaceae	Ardisia gracilenta C.M.Hu & J.E.Vidal		x			5/3	722916	1711735	
21	Primulaceae	Ardisia gracilenta C.M.Hu & J.E.Vidal		x			5/5	722080	1713133	
22	Rubiaceae	Argostemma bariense Pierre ex Pit.		x			2/6	752943	1720599	
	Rubiaceae	Brachytome wallichii Hookf.		x			4/1	728886	1712825	
24	Rubiaceae	Brachytome wallichii Hook f.		x			4/2	728974	1712562	
25	Rubiaceae	Brachytome wallichii Hook.f.					4/4	730017	1712249	
303	matura de la companya della companya della companya de la companya de la companya della companya			X	_					
26	Melastomataceae	Bredia sp. [new genus record for Laos]		×			2/5	723254	1710986	
27	Theaceae	Camellia sp. 1				X	5/1	723071	1710374	
28	Theaceae	Camellia sp. 1				X	5/6	722534	1713764	
29	Rubiaceae	Chassalia curviflora (Wall.) Thwaites		×			3/1	734837	1712290	
30	Daphniphyllaceae	Daphniphyllum beddomei Craib		X			3/1	734837	1712290	
31	Daphniphyllaceae	Daphniphyllum beddomei Craib		X			3/2	735209	1712032	
32	Daphniphyllaceae	Daphniphyllum beddomei Craib		X			3/3	735792	1712515	
33	Daphniphyllaceae	Daphniphyllum beddomei Craib		×			3/4	731614	1712736	
34	Daphniphyllaceae	Daphniphyllum beddomei Craib		x			3/5	731869	1712562	
35	Daphniphyllaceae	Daphniphyllum beddomei Craib		x			3/6	732041	1712500	
36	Elaeocarpaceae	Elaeocarpus dubius DC.		x			1/3	752318	1717523	
37	Elaeocarpaceae	Elaeocarpus dubius DC.		x			1/4	751395	1717920	
38	Elaeocarpaceae	Elaeocarpus dubius DC.		×			2/1	750740	1722688	
39	Elaeocarpaceae	Elaeocarpus dubius DC.		×			2/2	750569	1723483	
10	Elaeocarpaceae	Elaeocarpus dubius DC.		×			2/4	752726	1722359	
41	Elaeocarpaceae	Elaeocarpus limitaneus Hand-Mazz.		x			2/5	752836	1721953	
12	Gnetaceae	Gnetum gnemon L.		X			3/1	734837	1712290	
13	Euphorbiaceae	Gymnanthes remota (Steenis) Esser		x			4/1	728886	1712825	
14	Euphorbiaceae	Gymnanthes remota (Steenis) Esser		x			4/2	728974	1712562	
100	Euphorbiaceae	Gymnanthes remota (Steenis) Esser		x			4/3	729218	1712797	
46	Euphorbiaceae	Gymnanthes remota (Steenis) Esser		x			4/4	730017	1712249	
1237	Euphorbiaceae	Gymnanthes remota (Steenis) Esser		x			4/5	730445	1712019	
003	Euphorbiaceae	Gymnanthes remota (Steenis) Esser		x			4/6	731205	1712548	
	Araliaceae	Heptapleurum cambodianum (Yahara & Tagane) Lowr	v & G.				1/4	751395	1717920	
	Araliaceae		-				1/6	752607	1719693	
=		Heptapleurum cambodianum (Yahara & Tagane) Lowry & G.N. Hantaplaurum cambodianum (Yahara & Tagane) Lowry & G.N.		_			73.2			
- 7	Araliaceae	Heptapleurum cambodianum (Yahara & Tagane) Lowry & G.N Heptapleurum cambodianum (Yahara & Tagane) Lowry & G.N					3/4	731614	1712736	
1,503	Araliaceae						3/5	731869	1712562	
ann'r	Araliaceae	Heptapleurum cambodianum (Yahara & Tagane) Lowr	-	-			5/3	722916	1711735	
and.	Araliaceae	Heptapleurum cambodianum (Yahara & Tagane) Lowr	The same of the same of	_			5/5	722080	1713133	
	Araliaceae	Heptapleurum cambodianum (Yahara & Tagane) Lowr	y & G.	20			5/6	722534	1713764	
257	Aquifoliaceae	Hex chapaensis Merr.		X			4/6	731205	1712548	
T.	Aquifoliaceae	Ilex chapaensis Merr.		X			5/1	723071	1710374	

58 A	quifoliaceae	Ilex chapaensis Merr.		x		5/2	723254	1710986
59 A	quifoliaceae	Ilex chapaensis Merr.		x		5/3	722916	1711735
30 L	auraceae	Lindera bokorensis Yahara & Tagane		x		1/5	751734	1717636
31 L	auraceae	Lindera bokorensis Yahara & Tagane		x		2/6	752943	1720599
2 L	auraceae	Lindera bokorensis Yahara & Tagane		x		4/1	728886	1712825
3 L	auraceae	Lindera bokorensis Yahara & Tagane		x		4/3	729218	1712797
4 L	auraceae	Lindera bokorensis Yahara & Tagane		x		4/4	730017	1712249
35 L	auraceae	Lindera bokorensis Yahara & Tagane		x		4/5	730445	1712019
6 F	agaceae	Lithocarpus elephantum (Hance) A.Camus		x		3/2	735209	1712032
7 F	agaceae	Lithocarpus elephantum (Hance) A.Camus		x		3/5	731869	1712562
18 F	agaceae	Lithocarpus elephantum (Hance) A.Camus		x		3/6	732041	1712500
99 F	agaceae	Lithocarpus pierrei (Hickel & A.Camus) A.Camus		x		1/1	752943	1719617
70 F	agaceae	Lithocarpus pierrei (Hickel & A.Camus) A.Camus		x		1/6	752607	1719693
1 F	agaceae	Lithocarpus pierrei (Hickel & A.Camus) A.Camus		x		2/1	750740	1722688
2 F	agaceae	Lithocarpus pierrei (Hickel & A.Camus) A.Camus		x		2/4	752726	1722359
100	'agaceae	Lithocarpus pierrei (Hickel & A.Camus) A.Camus		×	(i)	2/6	752943	1720599
	agaceae	Lithocarpus pierrei (Hickel & A.Camus) A.Camus		x		3/2	735209	1712032
553	agaceae	Lithocarpus pierrei (Hickel & A.Camus) A.Camus		x		3/6	732041	1712500
	agaceae	Lithocarpus pierrei (Hickel & A.Camus) A.Camus		×		5/1	723071	1710374
7 F	agaceae	Lithocarpus pierrei (Hickel & A.Camus) A.Camus		×	*	5/2	723254	1710986
78 F.	agaceae	Lithocarpus pierrei (Hickel & A.Camus) A.Camus		x		5/3	722916	1711735
0001	agaceae	Lithocarpus pierrei (Hickel & A.Camus) A.Camus		x		5/6	722534	1713764
30 L	auraceae	Machilus sp.			x	2/2	750569	1723483
81 S	apotaceae	Madhuca cochinchinensis (Pierre ex Dubard) H.J.Lar	m	x		2/5	752836	1721953
32 L	auraceae	Neolitsea sp.			x	1/5	751734	1717636
33 E	scalloniaceae	Polyosma dolichocarpa Merr.		x		2/4	752726	1722359
34 E	scalloniaceae	Polyosma dolichocarpa Merr.		x		2/6	752943	1720599
35 R	tubiaceae	Psychotria cambodiana Pierre ex Pit.		x		4/1	728886	1712825
36 R	tubiaceae	Psychotria cambodiana Pierre ex Pit.		x		4/2	728974	1712562
37 R	tubiaceae	Psychotria cambodiana Pierre ex Pit.		x		4/3	729218	1712797
88 F	agaceae	Quercus langbianensis Hickel & A.Camus	NT	x		4/1	728886	1712825
39 F	agaceae	Quercus langbianensis Hickel & A.Camus	NT	x		4/2	728974	1712562
90 F	agaceae	Quercus langbianensis Hickel & A.Camus	NT	x		4/3	729218	1712797
91 F	agaceae	Quercus langbianensis Hickel & A.Camus	NT	x		4/4	730017	1712249
92 F	agaceae	Quercus langbianensis Hickel & A.Camus	NT	x		4/5	730445	1712019
_	agaceae	Quercus sp.1			x	1/1	752943	1719617
94 F	agaceae	Quercus sp.1			x	1/2	752607	1718678
95 S	apotaceae	Sarcosperma kontumense Gagnep. ex Aubrév.		x	125	2/4	752726	1722359
96 S	ymplocaceae	Symplocos wikstroemiifolia Hayata		x		4/1	728886	1712825
97 S	ymplocaceae	Symplocos wikstroemiifolia Hayata		x		4/2	728974	1712562
-	ymplocaceae	Symplocos wikstroemiifolia Hayata		x		4/3	729218	1712797
99 S	ymplocaceae	Symplocos wikstroemiifolia Hayata		x		4/4	730017	1712249
12172	ymplocaceae	Symplocos wikstroemiifolia Hayata		x		4/5	730445	1712019
01 8	ymplocaceae	Symplocos wikstroemiifolia Hayata		x		4/6	731205	1712548
3-37	ymplocaceae	Symplocos wikstroemiifolia Hayata		x	- 34	5/1	723071	1710374
OFFICE PROPERTY.	ymplocaceae	Symplocos wikstroemiifolia Hayata		x		5/6	722534	1713764
Sections.	tubiaceae	Urophyllum sp. 1 (new genus record for Laos)		x		2/1	750740	1722688

106 Rubtaceae	Urophylium sp. 3 (new genus record for Laos)		×		2/6	752943	1720599
07 Ericaceae	Vaccinium sp. 1			30	2/2	750569	1723483
108 Polygalaceae	Xanthophyllum ellipticum Korth. ex Miq.		x		1/3	752318	1717523
109 Polygalaceae	Xanthophyllum ellipticum Korth. ex Miq.		×		1/5	751734	1717636
110 Polygalaceae	Xanthophyllum ellipticum Korth. ex Miq.		x		2/1	750740	1722688
111 Polygalaceae	Xanthophyllum ellipticum Korth. ex Miq.		x		2/2	750569	1723483
112 Polygalaceae	Xanthophyllum ellipticum Korth. ex Miq.		x		2/3	751025	1722672
113 Polygalaceae	Xanthophyllum ellipticum Korth. ex Miq.		x		2/4	752726	1722359
114 Polygalaceae	Xanthophyllum sp. 1			x	5/1	723071	1710374
115 Zingiberaceae	Zingiber mellis Škorničk., H.Đ.Trần & Šída f.	EN	x	3000	3/3	735792	1712515
116 Podocarpaceae	Nageia fleuryi (Hickel) de Laub.	NT.			2/3	751025	1722672
117 Podocarpaceae	Nageia fleuryi (Hickel) de Laub.	NT			5/6	722534	1713764
118 Pinaceae	Pinus dalatensis Ferré	NT			2/1	750740	1722688
119 Pittostoraceae	Pittosporum pauciflorum Hook. & Arn.	VU			4/1	728886	1712825
120 Pittostoraceae	Pittosporum pauciflorum Hook. & Arn.	VU			4/6	731205	1712548
121 Pittostoraceae	Pittosporum pauciflorum Hook & Arn.	VU			5/1	723071	1710374
122 Pittostoraceae	Pittosporum pauciflorum Hook. & Arn.	VU			5/2	723254	1710986
123 Pittostoraceae	Pittosporum pauciflorum Hook. & Arn.	VU			5/3	722916	1711735

				End	lemic Spec	ies		U	Alt	
Group and Family	Common Name	Scientific Name	GT	First Reccord	Second Reccord	The second second	Survey	x	Y	(m a.s.l)
Colobinae	Stump-tailed Macaque	Macaca arctoides	VU	No. 15. 50775			2	751472	1722999	1,259
Colobinae	Stump-tailed Macaque	Macaca arctoides	VU				3	722825	1712721	1,340
Colobinae	Stump-tailed Macaque	Macaca arctoides	VU				2	753085	1722328	1,140
Colobinae	Stump-tailed Macaque	Macaca arctoides	VU				3	732291	1711333	1,598
Colobinae	Stump-tailed Macaque	Macaca arctoides	VU				2	752030	1720813	1,209
Colobinae	Stump-tailed Macaque	Macaca arctoides	VU				2	753233	1721151	1,095
Colobinae	Stump-tailed Macaque	Macaca arctoides	VU				2	752624	1722764	1,220
Colobinae	Stump-tailed Macaque	Macaca arctoides	VU				3	733417	1712501	1,494
Colobinae	Stump-tailed Macaque	Macaca arctoides	VU				3	and a facilities of the facilities	1712541	1,599
Colobinae	Stump-tailed Macaque	Macaca arctoides	VU				3		1711473	1,517
Colobinae	Stump-tailed Macaque	Macaca arctoides	VU				4	The second second	1709941	1,559
Colobinae	Stump-tailed Macaque	Macaca arctoides	VU				4	and the last wall and be a last	1709973	1,467
Colobinae	Stump-tailed Macaque	Macaca arctoides	VU		_		4	-	1711619	1,311
Colobinae	Stump-tailed Macaque	Macaca arctoides	VU				4	The State of the S	1711408	1,615
Colobinae	Stump-tailed Macaque	Macaca arctoídes	VU				4	and the contract of the last of the contract of	1709941	1,559
Colobinae	Stump-tailed Macaque	Macaca arctoides	VU	-			4	and the second section is a second	1711619	1,311
Colobinae	Stump-tailed Macaque	Macaca arctoides	VU		_	_	5		1711560	1,219
Colobinae	Stump-tailed Macaque	Macaca arctoides	VU				5		1711389	1,206
Hylobatinae	Buff-cheeked Gibbon	Nomascus annamensis	EN				1		1719462	1,135
Hylobatinae	Buff-cheeked Gibbon	Nomascus annamensis	EN				1	And the best property and the latest and	1719265	1,167
Hylobatinae	Buff-cheeked Gibbon	Nomascus annamensis	EN				2		1721669	1,160
Hylobatinae	Buff-cheeked Gibbon	Nomascus annamensis	EN				4	729900	1710465	1,439
Hylobatinae	Buff-cheeked Gibbon	Nomascus annamensis	EN				4		1711647	1,510
Colobinae	Red-shanked Douc Langur	Pygathrix nemaeus	CR				2	751402	1722656	1,243
Colobinae	Red-shanked Douc Langur	Pygathrix nemaeus	CR				3	732493	1712583	1,623
Colobinae	Red-shanked Douc Langur	Pygathrix nemaeus	CR				4	730836	1710015	1,600
Colobinae	Red-shanked Douc Langur	Pygathrix nemaeus	CR				4	730837	1710699	1,565
Colobinae	Red-shanked Douc Langur	Pygathrix nemaeus	CR				4	730837	1710015	1,600
Colobinae	Red-shanked Douc Langur	Pygathrix nemaeus	CR				4	730838	1710700	1,565
Colobinae	Red-shanked Douc Langur	Pygathrix nemaeus	CR				4	730085	1710377	1,339
Colobinae	Red-shanked Douc Langur	Pygathrix nemaeus	CR				4	730566	1709941	1,559
Manidae	Chinese Pangolin	Manis pentadactyla	CR				1	make the second second	1717914	1,133
Manidae	Chinese Pangolin	Manis pentadactyla	CR				1	751078	1717929	1,123
Manidae	Chinese Pangolin	Manis pentadactyla	CR				1	751090	1717921	1,129
Manidae	Chinese Pangolin	Manis pentadactyla	CR				2	CONTRACTOR STATES	1724419	1,210
Manidae	Chinese Pangolin	Manis pentadactyla	CR				2	emispherson visited at the	1723050	1,107
Manidae	Chinese Pangolin	Manis pentadactyla	CR				4	man di managari di	1709538	1,357
Manidae	Chinese Pangolin	Manis pentadactyla	CR				4		1709978	1,157
Manidae	Sunda Pangolin	Manis javanica	CR				2		1722746	1,117
Manidae	Chinese Pangolin	Manis pentadactyla	CR				2		1721101	1,081
Manidae	Chinese Pangolin	Manis pentadactyla	CR				2	751361		1,249
Manidae	Sunda Pangolin	Manis javanica	CR				2	AND DESCRIPTION OF THE PARTY OF	1723932	1,240
Manidae	Sunda Pangolin	Manis javanica	CR				2		1722746	1,117
Manidae	Sunda Pangolin	Manis javanica	CR				1		1718763	1,103
Manidae	Sunda Pangolin	Manis javanica	CR				1		1717708	1,077
Manidae	Sunda Pangolin	Manis javanica	CR				1		1718740	1,096
Manidae	Sunda Pangolin	Manis javanica	CR				1		1717133	1,055
Manidae	Sunda Pangolin	Manis javanica	CR				1	Control of the Contro	1717678	1,055
Manidae	Sunda Pangolin	Manis javanica	CR				1		1717708	1,055
Manidae	Sunda Pangolin	Manis javanica	CR				1		1718019	1,108
Manidae	Sunda Pangolin	Manis javanica	CR				2		1720851	1,135
Ursidae	Asiatic Black Bear	Ursus thibetanus	VU				2	THE PROPERTY AND ADDRESS OF TAXABLE PARTY.	1722656	1,220
Ursidae	Sun Bear	Helarctos malayanus	VU				2		1722669	1,226
Ursidae	Sun Bear	Helarctos malayanus	VU				2		1722243	1,248
Ursidae	Sun Bear	Helarctos malayanus	VU				4		1710074	1,255
Ursidae	Sun Bear	Helarctos malayanus	VU				4		1709947	1,184
Ursidae	Sun Bear	Helarctos malayanus	VU				4	728834	1709911	1,212

Ursidae	Sun Bear	Helarctos malayanus	VU	4	728838 1709910	1,230
Ursidae	Sun Bear	Helarctos malayanus	VU	5	723129 1712261	1,284
Ursidae	Sun Bear	Helarctos malayanus	VU	5	723266 1712237	1,287
Ursidae	Sun Bear	Helarctos malayanus	VU	5	723382 1712245	1,279
Ursidae	Sun Bear	Helarctos malayanus	VU	5	723520 1712263	1,273
Ursidae	Sun Bear	Helarctos malayanus	VU	5	723520 1712262	1,268
Ursidae	Sun Bear	Helarctos malayanus	VU	5	723564 1712247	1,243
Ursidae	Sun Bear	Helarctos malayanus	VU	5	723564 1712254	1,251
Ursidae	Sun Bear	Helarctos malayanus	VU	5	723643 1712291	1,267
Ursidae	Sun Bear	Helarctos malayanus	VU	5	723642 1712298	
Ursidae	Sun Bear	Helarctos malayanus	VU	5	723665 1712334	1,231
Ursidae	Sun Bear	Helarctos malayanus	VU	5	721642 1713606	1,323
Ursidae	Sun Bear	Helarctos malayanus	VU	5	723266 1712237	1,287
Ursidae	Sun Bear	Helarctos malayanus	VU	5	723382 1712245	1,279
Ursidae	Sun Bear	Helarctos malayanus	vu	5	723520 1712263	1,273
Ursidae	Sun Bear	Helarctos malayanus	VU	5	723520 1712262	1,268
Ursidae	Sun Bear	Helarctos malayanus	VU	5	723564 1712247	1,243
Ursidae	Sun Bear	Helarctos malayanus	VU	5	723564 1712254	1,251
Ursidae	Sun Bear	Helarctos malayanus	VU	5	723643 1712291	1,267
Ursidae	Sun Bear	Helarctos malayanus	VU	5	723642 1712298	1,270
Ursidae	Sun Bear	Helarctos malayanus	VU	5	723665 1712334	1,231
Bovidae	Chinese Serow	Capricornis milneedwardsii	vu	3	732425 1712541	1,599
Bovidae	Chinese Serow	Capricornis milneedwardsii	VU	4	731020 1711408	1,615
Bovidae	Chinese Serow	Capricornis milneedwardsii	VU	3	732923 1712124	1,574
Bovidae	Chinese Serow	Capricornis milneedwardsii	VU	4	729097 1710186	1,205
1021 12111111	The state of the s					
Bovidae	Chinese Serow	Capricornis milneedwardsii	VU	3	732923 1712124	1,574
Bovidae	Chinese Serow	Capricornis milneedwardsii	VU	4	729934 1710026	
Bovidae	Chinese Serow	Capricornis milneedwardsii	VU	4	730190 1710041	1,455
Bovidae	Chinese Serow	Capricornis milneedwardsii	VU	4	730197 1710040	
Bovidae	Chinese Serow	Capricornis milneedwardsii	VU	4	730303 1709908	1,510
Bovidae	Chinese Serow	Capricornis milneedwardsii	VU	4	730303 1709897	1,510
Bovidae	Chinese Serow	Capricornis milneedwardsii	VU	4	730672 1711061	1,595
Bovidae	Chinese Serow	Capricornis milneedwardsii	VU	4	730967 1711228	
Bovidae	Chinese Serow	Capricornis milneedwardsii	VU	4	730969 1711206	THE RESERVE TO SERVE
Bovidae	Chinese Serow	Capricornis milneedwardsii	VU	4	730975 1711190	the state of the s
Bovidae	Chinese Serow	Capricornis milneedwardsii	VU	4	730977 1711342	1,355
Bovidae	Chinese Serow	Capricornis milneedwardsii	VU	4	730977 1711343	1,590
Bovidae	Chinese Serow	Capricornis milneedwardsii	VU	5	723011 1713638	
Bovidae	Chinese Serow	Capricornis milneedwardsii	VU	2	751570 1720922	1,218
Bovidae	Chinese Serow	Capricornis milneedwardsii	VU	2	751361 1720881	1,228
Bovidae	Chinese Serow	Capricornis milneedwardsii	VU	2	749913 1722013	1,175
Bovidae	Chinese Serow	Capricornis milneedwardsii	VU	2	749758 1721516	
Bovidae	Chinese Serow	Capricornis milneedwardsii	VU	3	734177 1711333	1,314
Bovidae	Chinese Serow	Capricornis milneedwardsii	VU	3	733865 1710656	1,446
Bavidae	Chinese Serow	Capricornis milneedwardsii	VU	. 3	733556 1710165	1,333
Bovidae	Chinese Serow	Capricornis milneedwardsii	VU	3	733292 1709346	
Bovidae	Chinese Serow	Capricornis milneedwardsii	VU	3	732551 1710388	1,344
Bovidae	Chinese Serow	Capricornis milneedwardsii	VU	3	732681 1711965	1,667
Bovidae	Chinese Serow	Capricornis milneedwardsii	VU	3	732758 1711932	1,671
Bovidae	Chinese Serow	Capricornis milneedwardsii	VU	3	732815 1711948	1,677
Bovidae	Chinese Serow	Capricornis milneedwardsii	VU	3	732819 1711947	1,677
Bovidae	Chinese Serow	Capricornis milneedwardsii	VU	3	732982 1712151	
Bovidae	Chinese Serow	Capricornis milneedwardsii	VU	3	733362 1709377	
Bovidae	Chinese Serow	Capricornis milneedwardsii	VU	3	733910 1709537	
Bovidae	Chinese Serow	Capricornis milneedwardsii	VU	3	733342 1709203	
Bovidae	Chinese Serow	Capricornis milneedwardsii	VU	4	729021 1711816	
Bovidae	Chinese Serow	Capricornis milneedwardsii	VU	4	729022 1710187	
Bovidae	Chinese Serow	Capricornis milneedwardsii	VU	4	729002 1710199	
Bovidae	Chinese Serow	Capricornis milneedwardsii	VU	4	728857 1710251	A STATE OF THE PERSON NAMED IN
Bovidae	Chinese Serow	Capricornis milneedwardsii	VU	4	728435 1710597	
Bovidae	Chinese Serow	Capricornis milneedwardsii	VU	4	727902 1710831	
Bovidae	Chinese Serow	Capricornis milneedwardsii	VU	4	730788 1710614	
Bovidae	Chinese Serow	Capricornis milneedwardsii	VU	4	730788 1710814	- Carl Street Contract
Bovidae Bovidae	Chinese Serow	Capricornis milneedwardsii	VU	4	729762 1710465	T-100 (100 (100 (100 (100 (100 (100 (100
A CONTRACTOR OF THE PARTY OF TH			VU	4	THE RESIDENCE OF THE PARTY OF T	-
Bovidae	Chinese Serow	Capricornis milneedwardsii	YU	4	728837 1709926	1,219

Bovidae	Chinese Serow	Capricornis milneedwardsii	VU	4	728838 1709926	1,219
Bovidae	Chinese Serow	Capricornis milneedwardsii	VU	4	728966 1710048	1,201
Cervidae	Sambar Deer	Cervus unicolor	VU	5	721100 1711389	1,206
Cervidae	Sambar Deer	Cervus unicolor	VU	1	751361 1722393	1,243
Cervidae	Sambar Deer	Cervus unicolor	VU	1	751357 1722333	1,247
Cervidae	Sambar Deer	Cervus unicolor	VU	1	751999 1716192	1,015
Cervidae	Sambar Deer	Cervus unicolor	VU	2	751357 1722333	1,247
Cervidae	Sambar Deer	Cervus unicolor	VU	3	734416 1711606	1,244
Cervidae	Sambar Deer	Cervus unicolor	VU	3	734540 1711897	1,234
Cervidae	Sambar Deer	Cervus unicolor	VU	1	752165 1716093	1,126
Cervidae	Sambar Deer	Cervus unicolor	VU	1	753475 1718680	1,105
Cervidae	Sambar Deer	Cervus unicolor	VU	1	751873 1718713	1,081
Cervidae	Sambar Deer	Cervus unicolor	VU	2	749864 1722653	1,155
Cervidae	Sambar Deer	Cervus unicolor	VU	2	749874 1722628	1,154
Cervidae	Sambar Deer	Cervus unicolor	VU	2	749861 1722258	1,157
Cervidae	Sambar Deer	Cervus unicolor	VU	2	750719 1722436	1,255
Cervidae	Sambar Deer	Cervus unicolor	VU	2	750835 1722538	1,262
Cervidae	Sambar Deer	Cervus unicolor	VU	2	750719 1722436	1,233
Cervidae	Sambar Deer	Cervus unicolor	VU	2	750835 1722538	1,242
Cervidae	Sambar Deer	Cervus unicolor	VU	3	734364 1713062	1,242
Cervidae	Sambar Deer	Cervus unicolor	VU	4	729375 1710315	1,276
Cervidae	Sambar Deer	Cervus unicolor	VU	4	729543 1710458	1,276
Cervidae	Sambar Deer	Cervus unicolor	VU	4	729726 1710575	1,300
Cervidae	Sambar Deer	Cervus unicolor	VU	4	729799 1711609	1,314
Cervidae	Sambar Deer	Cervus unicolor	VU	4	729630 1710450	1,272
Cervidae	Sambar Deer	Cervus unicolor	VU	5	721483 1713559	1,285
Cervidae	Sambar Deer	Cervus unicolor	VU	5	721503 1713582	1,297
Mustelidae	Smooth-coated Otter	Lutrogale perspicillata	VU	3	732896 1709422	1,341
Mustelidae	Great Hog Badger	Arctonyx collaris	VU	5	721472 1713389	1,324
Cercopithecidae	Northern Pig-tailed Macaque	Macaca leonina	VU	5	721848 1711560	1,219
Cercopithecidae	Northern Pig-tailed Macaque		VU	5	721848 1711560	1,219
Viverridae	Owston's Civet	Chrotogale owstoni	EN	3	733458 1711473	1,517

2		Species	GT	Endemism Species				Coordinates		Alt
3				First Reccord	Second Reccord	New SP Candidate	Survey block	N	E	(m a.s.l)
4	LIZARDS									
5	Anguidae	Dopasia sokolovi			×		4	15.470230	107.182620	1322
6	Agamidae	Acanthosaura prasina		x	77.		4	15.469810	107.175920	1520
7	Scincidae	Pseudocalotes ziegleri			X		3	15,478276	107.154488	1440
8	Scincidae	Plestiodon quadrilineatus		x			1	15.535272	107.338804	1080
9	Elaphidae	Bungarus słowinskii	VU				2	15.555660	107.358260	1080
10										
11	AMPHIBIANS - FROGS									
12	Ranidae	Amolops spinapectoralis		X			3	15.502398	107.368455	1170
13	Dicroglossidae	Quasipaa sp.				x		15.478276	107.154488	1440
14	Dicroglossidae	Limnonectes poilani		x				15.539671	107,353805	1065
15	Megophryidae	Leptobrachella firthi		x			1	15,544283	107,352045	1080
16	Megophryidae	Xenophrys cf maosonensis				x	2	15,544283	107.352045	1090
17										
18	Rhacophoridae	Rhacophorus sp nov				x	2	15.459712	107.285291	1185
19	Rhacophoridae	Theloderma truongsonensis		x			4	15.478276	107.154488	1455
20	Rhacophoridae	Kurixalus cf gryllus	VU				4	15.478428	107.152935	1450

Annex 7. Some pictures of wildlife from camera trapping



Cam 1_SB1: Annamite Muntjac

Cam 1_SB1: Small-toothed Ferret Badger



Cam 1_SB1: Silvered Pheasant (female)

Cam 1_SB1: Masked Palm Civet



Cam 2_SB1: East Asian Porcupine

Cam 2_SB1: Annamite Muntjac



Cam 3_SB1: Silvered Pheasant (female)

Cam 3_SB1: Berdmore's berylmys Rat



Cam 5_SB1: Wild Pig

Cam 2_SB2: Red Muntjac



Cam 2_SB2: Masked Palm Civet



Cam 2_SB2: Wild Pig (?)

Cam 2_SB2: Annamite Muntjac



Cam 2_SB2: Red Muntjac

Cam 2_SB2: Annamite Muntjac



Cam 2_SB2: Large Indian Civet

Cam 2_SB2: Eurasian Wild Pig



Cam 3_SB2: Stump-tailed Macaque (VU)



Cam 3_SB2: Annamite Muntjac

Cam 3_SB2: Black-hood Laughingthrush



Cam 3_SB2: Red Muntjac



Cam 3_SB2: Wild Pig (?)



Cam 4_SB2: Annamite Muntjac



Cam 4_SB2: Stump-tailed Macaque (VU)



Cam 4_SB2: Wild Pig (?)



Cam 5_SB2: Silvered Pheasant (sub-species) – male



Cam 6_SB2: Wild Pig

Cam 6_SB2: Stump-tailed Macaque (VU)



Cam 2_SB3: Stump-tailed Macaque (VU)



Cam 2_SB3: Chinese Serow (VU)



Cam 3_SB3: Crab-eating Mongoose

Cam 3_SB3: Stump-tailed Macaque (VU)



Cam 4_SB3: Chinese Serow (VU)



Cam 5_SB3: Brush-tailed Porcupine

Cam 5_SB3: Silvered Pheasant (male)



Cam 1_SB4: Stump-tailed Macaque (VU) Cam 1_SB4: Crab-eating Mongoose



Cam 1_SB4: Chinese Serow (VU)



Cam 2_SB4: Annamite Muntjac

Cam 2_SB4: Stump-tailed Macaque (VU)



Cam 2_SB4: Red Muntjac



Cam 3_SB4: Annamite Muntjac



Cam 3_SB4: Silvered Pheasant (males and female)



Cam 3_SB4: Red-shanked Douc Langur (CR)



Cam 3_SB4: Red Muntjac

Cam 3_SB4: Stump-tailed Macaque (VU)



Cam 3_SB4: Small Asian Mongoose



Cam 3_SB5: Northern Pig-tailed Macaque (VU)



Cam 4_SB4: Brush-tailed Porcupine



Cam 4_SB4: Annamite Muntjac (female?)



Cam 4_SB4: Stump-tailed Macaque (VU)



Cam 4_SB4: Annamite Muntjac

Cam 4_SB4: Crab-eating Mongoose



Cam 4_SB4: Masked Palm Civet



Cam 5_SB4: Long-tailed Giant Rat

Cam 5_SB4: Chinese Serow (VU)



Cam 5_SB4: Small-toothed Ferret Badger Marten

Cam 5_SB4: Yellow-throated





Cam 5_SB4: Annamite Muntjac

Cam 5_SB4: Eurasian Wild Pig





Cam 6_SB4: Silvered Pheasant (males, sub-species)

Cam 6_SB4: Annamite Muntjac



Cam 1_SB5: Yellow-throated Marten



Cam 1_SB5: Common Treeshrew (?)



Cam 1_SB5: Annamite Muntjac



Cam 1_SB5: Small-toothed Ferret Badger







Cam 1_SB5: Masked Palm Civet

Cam 1_SB4: Pallas's squirrel



Cam 1_SB5: Variable Squirrel (?)



Cam 2_SB5: Yellow-throated Marten

Cam 2_SB5: Annamite Muntjac (?)



Cam 2_SB5: Northern Pig-tailed Macaque (VU)

Cam 2_SB5: Red Muntjac



Cam 2_SB5: Sambar Deer (VU)



Cam 3_SB5: Black Giant Squirrel

Cam 3_SB5: Annamite Muntjac



Cam 3_SB5: Red Muntjac

Cam 3_SB5: Red Junglefowl



Cam 4_SB5: Annamite Muntjac

Cam 4_SB4: Stump-tailed Macaque (VU)



Cam 5_SB5: Wild Pig

Cam 6_SB5: Great Hog Badger (VU)



Cam 5_SB5: Annamite Muntjac



Cam 5_SB3: Annamite Muntjac



Cam 5_SB3: Crab-eating Mongoose



Cam 6_SB3: Owston's Civet Cam 6_SB3: Masked Palm Civet Badger

Cam 6_SB3: Small-toothed Ferret



Cam 7_SB3: Annamite Muntjac

Annex 8. Some other incidental records

Fish

Fish: a total of 9 fish species were found by opportunistic in small upstream of SB1 and SB2 with some photographs, but did not listed for this report. Most interesting was the record of important endemic genus which is usually found only in upstream at high elevation such such as the Genus of *Schistura*, *Annamia*, *Vamanenia* and *Poropuntius* (see below).



Bird

The bird survey was conducted by the bird team separately from this assignment; however, a total of over 130 bird species were recorded by opportunistic encounters with some photographs during the surveys especially from the dry season as more winter birds visiting the area. Most interesting was the record of Crested Argus *Rheinardia ocellata* (EN) which was detected from its morning song was heard in the block 1 on July 13 and 14, 2021. This bird was present along the border area with Vietnam. During the dry season this bird gave a call every day in SB1 which were heard from the Base-Camp 1 on the east and north. Often, its calls were heard in evening at at 6pm and morning at 7am from December 6 to 13, 2021. The Annamite Mountain Range of Lao and Vietnam is the habitat of this bird, but it is really rare. As large ground bird is vulnerable to be trapped and was extirpated in many places of the Annamite. It would be present in SB2 as well but we did not observe in early morning

and evening since we have no sub-camp in this block. Feathure of Crested Argus was found in Ban Dak Ta-ok, it was hunted with snare in 2021 from the SB1 - Lao-Vietnam border (see below).



Feather of Crested Argus from Ban Dak Ta-ok noy

Also, feathers of Silvered Pheasant *Lophura nycthemera* and Siamese Fireback *Lophura diardi* and were recorded in SB1 and SB2. Interestingly, several males and females of Silvered Pheasant were caught on camera traps (SB1, SB2, SB3, and SB4). According to the bird

photos from the camera traps is a sub-species to Silvered Pheasant. It is rare and first record of Laos.

As well as Wreathed Hornbill *Aceros nipalensis* (VU) as 5 individuals were seen directly in SB1 from flying overhead during the dry season survey on December 8, 2021, just near the Lao-Vietnam border; and Great Hornbill *Buceros bicornis* (VU) as a pair was seen flying overhead in SB2 on December 10, 2021. The Wreathed Hornbill is the first record in the area and not listed in the IBAT for the area. These birds are nationally conservation significance. In addition, other important and endemic birds are Oriential Pied Hornbill *Anthracoceros albirostris*, White-stripped Magpie, Vietnamese Cutia *Cutia legalleni*.

Seasonal variation and distribution of bird species in the survey area is quite different as more species of birds were observed during the dry season since more winder birds visiting the area, and some specific birds were observed such as Wreathed Hornbill (VU) and Whitestripped Magpie which were not observed during the wet season survey.

Annex 9. Permission of the survey team

ສາທາລະນະລັດ ປະຊາທິປະໄຕ ປະຊາຊິນລາວ
ສັນຕິພາບ ເອກະລາດ ປະຊາທິປະໄຕ ເອກະພາບ ວັດທະນາຖາວອນ
ຄະນະສະເພາະກິດ ໂຄວິດເມືອງລະມາມ
ຫ້ອງການສາລະນະສຸກ
ໂທລະສັບ ose 211328 ລະມາມ,ລິງວັນທີ <u>30. 11. 21</u> .
ໜັງສືຢັ້ງຢືນ
ຫ້ອງການສາທາລະນະສເມືອງລະມາມ ວ່າດ້ວຍ:ການອະນຸມັດເດີນທາງ
-ອີງຕາມ: ຂໍ້ຕົກລິງຂອງລັດຖະມົນຕີ ວ່າການກະຊວງສາຫາລະນະສຸກ ສະບັບເລກທີ 1845/ກຊສ,ລິງວັນທີ 26 ຕຸລາ 2009
ວ່າດ້ວຍການຈັດຕັ້ງ ແລະ ເດື່ອນໄຫວຂອງຫ້ອງການສາທາລະນະສຸກເມືອງ.
-ອີງຕາມ: ໃບແຈ້ງການຂອງທ່ານເຈົ້າເມືອງ-ເມືອງລະມາມ ສະບັບເລກທີ 007/ຈມ,ລິງວັນທີ 14 ສິງຫາ 2021, ວ່າດ້ວຍ ການເຟີມ
ທະວີການປ້ອງກັນ,ຄວບຄຸມ ແລະ ການແກ້ໄຂການລະບາດຂອ້ງພະບາດໂຄວິດ-າອ.
-ອີງຕາມ: ກອງປະຊຸມ ປຶກສາຫາລືເຫັນດີເອກະພາບຂອງຄະນະສະເພາະກິດຂັ້ນແຂວງ ແລະ ຂັ້ນເມືອງຄັ້ງວັນທີ 13 ສິງຫາ 2021.
ຫ້ອງການສາຫາລະນະສຸກເມືອງລະມາມ ຮອງປະທານສະເພາະກິດຂຶ້ນເມືອງ (ຜູ້ປະຈາການ) ເຫັນດີອະນຸຍາດໃຫ້:
-ลี และ บามละกุบ: ชามาไปอับ ครายาบางเปป - อายุ อาลีบ:เมรมาก)าง
บ้านผู้ปะจุบัน เอร ขอ เมือง 13 เการ และ และ เลือง 25 เการ เมือง 13 เการ เการ เการ วาร เการ เการ วาร เการ เการ ว
(Jay: 50.27.7) ((20): 53.27.9)
- ໃນລະຫວ່າງ ວັນທີ ່ 2 :- (12.) 1. (1.) . 2022 2 021 . (ຈຳນວນ້ວັນ)
-ຜູ້ກ່ຽວໄດ້ຮັບການສັກຢາວັກຊີນເຂັ້ມ າ 🗗 ວັນທີ 28 - 5 - 34 - ເຂັ້ມ 2 🗗 ວັນທີສັກຄົບທັງ 2 ເຂັ້ມ
อันที
> เพลดินทานเดินหาว: คั้ง ค.ว. ขาวุขาวาวาวาวาวาวาวาวาวาวาวาวาวาวาวาวาวา
ສະເພາະກິດຂຶ້ນເມືອງ ແລະ ໃຫ້ຖືກໄປພ້ອມ ເພື່ອຄວາມສະດວກໃນເວລາການເດີນທາງ.
ະໃນການເດີນທາງຕ້ອງໃຫ້ປະຕິບັດຕາມມາດຕາການ ປ້ອງກັນ ຄວບຄຸມ ແລະ ແກ້ໄຂການລະບາດຂອງພະຍາດໃຄວິດ-19 ວາງອອກ
ຢ່າງເຂັ່ມງອດ,ເປັນຕົ້ນແມ່ນ ຕ້ອງໃສ່ຜ້າອັດປາກ-ດັງ,ມີເຈວລ້າງມື ແລະ ຮັກສາໄລຍະຫ່າງ 01 ແມັດຂຶ້ນໄປ.
-ເອກະສານສະບັບນີ້ ແມ່ນຢັ້ງຢືນອະນຸຍາດເດີນທາງລະຫວ່າເມືອງ-ເມືອງເທົ່ານັ້ນ.
ດັ່ງນັ້ນ, ຈຶ່ງອອກໃບຢັ້ງຢືນສະບັບນີ້ ເພື່ອເປັນບ່ອນອີງ ແລະ ອຳນວຍຄວາມສະດວກໃຫ້ແກ່ຜູ້ກ່ຽວດ້ວຍ.
ຮອງປະທານຄະນະກຳມະການສະເພາະກິດຂັ້ນເມືອງ
ຕ້ານ ແລະ ຄວບຄຸມການລະບາດຂອງພະຍາດໂຄວິດ-າອ ຜູ້ປະຈາການ
(ຫົວໜ້າທ້ອງການສາທາລະນະສຸກເມືອງ ຜູ້ປະຈຳການ)
Togring &
ກຣ. ສີທິນ ສາຍວິໄລສັກ

ສາທາລະນະລັດ ປະຊາທິປະໄຕ ປະຊາຊິນລາວ ສັນຕິພາບ ເອກະລາດ ປະຊາທິປະໄຕ ເອກະພາບ ວັດທະນະຖາວອນ

ແຂວງເຊກອງ ພະແນກກະສິກຳ ແລະ ປ່າໄມ້

2047 ເລກທີ:___/ກປຂ.21 ເຊກອງ, ວັນທີ: <u>80 44</u>. 2ວ²7

ໃບສະເໜີ

ຮຽນ: ຫົວໜ້າຄະນະສະເພາະກິດ ຄວບຄຸມພະຍາດ COVID-19 ຂັ້ນແຂວງ ທີ່ນັບຖື
ເລື່ອງ: ຂໍສະເໜີທ່ານ ອອກຂໍ້ຕຶກລົງແຕ່ງຕັ້ງພະນັກງານລົງເຮັດວຽກຢູ່ພາກສະໜາມທີ່ເມືອງຕາກຈິງ
ແຂວງ ເຊກອງ

- ອີງຕາມ: ຄຳສັ່ງແນະນຳ ສະບັບເລກທີ 42/ຈອ.ຊກ, ລິງວັນທີ 20.8. 2021 ວ່າດ້ວຍສືບຕໍ່ການປ້ອງກັນ ແລະ ຄວບຄຸມຕ້ານ ແລະ ສະກັດກັ້ນການລະບາດຂອງພະບາດ ໂຄວິດ-19 ທີ່ວແຂວງເຊກອງ.
- ອີງຕາມ: ໜັງສືສະເໜີ ຂອງທີມງານຊົ່ງວຊານ ຈາກມະຫາວິທະຍາໄລແຫ່ງຊາດ ໃນຄັ້ງວັນທີ 23 /11/ 2021
 ເລື່ອງການລົງສຳຫຼວດຊີ້ວະນາງພັນຂອງທີມງານ ໃນນາມຊົ່ງວຊານຂອງບໍລິສັດ Impact Energy
 Asia Developmnt Limited (IEAD) ໃນໂຄງການພະລັງງານລົມ ທີ່ເມືອງດາກຈຶ່ງ, ແຂວງ
 ເຊກອງ ລະຫວ່າງວັນທີ 28 ພະຈີກ ຫາວັນ ທີ 20 ທັນວາ 2021

ພະແນກກະສິກຳ ແລະ ປ່າໄມ້ແຂວງ ຂໍຖືເປັນກຽດຮຽນສະເໜີມາຍັງ ຄະນະສະເພາະກິດຂັ້ນແຂວງ ເພື່ອຄົ້ນຄວ້າ ແລະ ພິຈາລະນາອະນຸມັດ ໃຫ້ຄະນະທີມງານຊ່ຽວຊານ ໃນການລົງສຳຫຼວດຊີວະນາໆພັນ ໃນນາມຊ່ຽວຊານຂອງບໍລິສັດ Impact Energy Asia Developmnt Limited (IEAD) ໃນໂຄງການພະລັງງານລົມ ທີ່ເມືອງດາກຈິງ, ແຂວງເຊກອງ ລະຫວ່າງ ວັນທີ 28 ພະຈີກ ຫາ ວັນທີ 20 ທັນວາ 2021 ເຊິ່ງມີລາຍຊື້ດັ່ງລຸ່ມນີ້:

- > ພາກສ່ວນທີມງານຊ່ຽວຊານຈາກມະຫາວິທະຍາໄລແຫ່ງຊາດ ມີຈຳນວນ 11 ຄົນ:
 - 1. ທ່ານ ປອ ໄພວັນ ເພຍປະລັດ
 - 2. ທ່ານ ປອ ທະນັນ ໂຄດປະທຸມ
 - 3. ທ່ານ ປອ ເພັດລາສີ ສຸລະເດັດ
 - 4. ທ່ານ ປອ ມັດມະນີ ສຸຂະວົງ
 - 5. ທ່ານ ດວງພະຈັນ ສຸວັນໄຊ
 - 6. ທ່ານ ທອງ ວົງພູທອນ
 - 7. ທ່ານ ບິດເຕີ້ ເບູເກວ
 - 8. ທ່ານ ນາທາແນວ ມີວລີ
 - 9. ທ່ານ ສູນທອນ ຟິລາວົງ
 - 10. ທ່ານ ແນບ ທອນພັກດີ
 - 11. ທ່ານ ວິລາສັກ ຈັນທະປົວສອນ
 - ພາກສ່ວນພະນັກງານວິຊາການຂຶ້ນແຂວງ 1 ທ່ານ :
 - 1. ທ່ານ ສີມຈິດ ບຸລະພອນ ຫົວໜ້າໜ່ວຍງານລ້ຽງສັດ,ຂະແໜງລ້ຽງສັດ ແລະ ການປະມົງ

ດັ່ງນັ້ນ ຈຶ່ງຮຽນສະເໜີມາຍັງທ່ານເພື່ອຕົ້ນຄວ້າ ແລະ ພິຈາລະນາຕາມຄວາມສື່ມຄວນນີ້ດ້ວຍ. 🛩

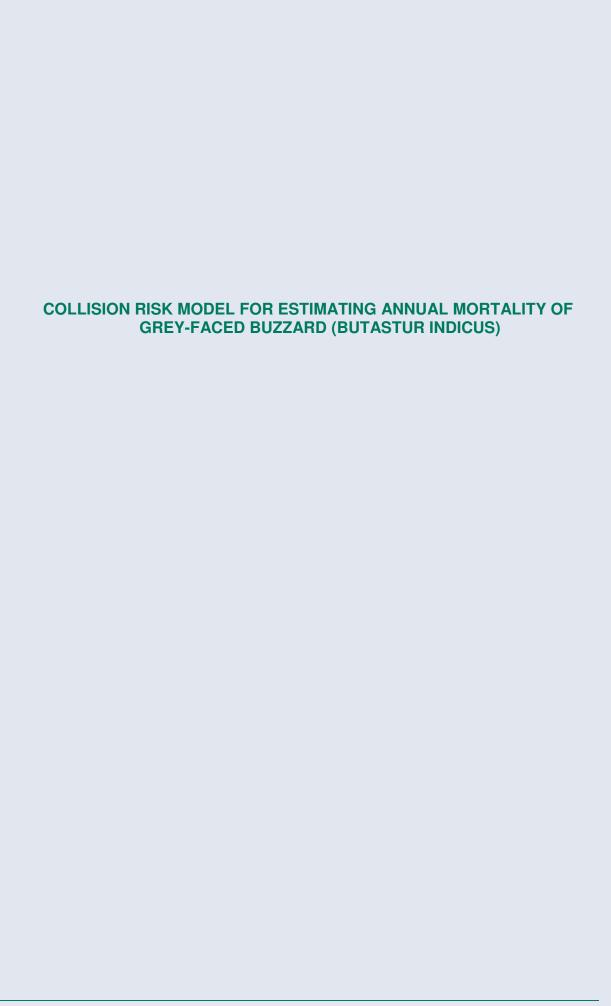
ຫົວໜ້າພະແນກກະສິກຳ ແລະ ປາໄມ້ 🗸

ເສີມສີ ສຸລິຕະ

Annex 10. List of External Experts for Consultations

	Field of	Organization
Name of Expert	expertise	
Dr. Mark Newman	Botany	Royal Botanic Garden Edinburgh, Scotland
Dr. Philip Thomas	Botany	Royal Botanic Garden Edinburgh, Scotland
Dr. Shuichiro Tangane	Botany	Kagoshima University, Japan
Dr. Tetsukazu Yahara	Botany	Kyushu Open University, Japan
Dr. Ngoc Nguyen Van	Botany	Da Lat University, Vietnam
Dr. Somran Suddee	Botany	Forest Herbarium, Thailand
Dr. Chatchai Ngernsaengsaruay	Botany	Kasetsart University, Thailand
Dr. Stuart Lindsay	Botany	Singapore Botanic Garden, Singapore
Dr. Will Duckworth	Wildlife	SCC of IUCN HQ/ Senior Biologist of WCS
Dr. Rob Timmins	Wildlife	Senior Biologist of WCS/Independent Researcher
Dr. Duc Hoang Minh	Wildlife	Southern Institute of Ecology, Ho Chi Minh
Dr. Bryan Stuart	Reptile	North Carolina Museum of Natural Sciences
Dr. Somphouthone Phimmachak	Reptile	National University of Laos, Vientiane





www.erm.com Version: 1.0 Project No.: 0598121 Client: Impact Energy Asia Development Limited (IEAD) March 2022

[Double-click to import picture]



Collision Risk Model for IEAD Monsoon Wind Power Project

Estimating annual mortality of Grey-faced buzzard (*Butastur indicus*)

15th February 2022

Project No.: 0598121



Document details	
Document title	Collision Risk Model for IEAD Monsoon Wind Power Project
Document subtitle	Estimating annual mortality of Grey-faced buzzard (Butastur indicus)
Project No.	0598121
Date	15th February 2022
Version	Draft 0.02
Author	Sebastian Ellis
Client Name	IEAD

Document	Document history					
				ERM approva	ll to issue	
Version	Revision	Author	Reviewed by	Name	Date	Comments
Draft	01	Sebastian Ellis	Les Hatton	Name	00.00.0000	First draft
Draft	02	Sebastian Ellis				Comments addressed, location figure added

Project No.:

Signature Page

15th February 2022

Collision Risk Model for IEAD Monsoon Wind Power Project

Estimating annual mortality of Grey-faced buzzard (Butastur indicus)

[Double click to insert signature]	[Double click to insert signature]
Name	Name
Job title	Job title
[Davida diak to incort signatura]	[Dauble eliels to income signature]
[Double click to insert signature]	[Double click to insert signature]
[Double click to insert signature] Name	[Double click to insert signature] Name

Environmental Resources Management Limited

2nd Floor, Exchequer Court

33 St Mary Axe

London

EC3A 8AA

© Copyright 2022 by ERM Worldwide Group Ltd and/or its affiliates ("ERM"). All rights reserved. No part of this work may be reproduced or transmitted in any form, or by any means, without the prior written permission of ERM.

www.erm.com 0598121

Version: Draft 0.02 Client: IEAD

CONTENTS

1.	INTRO	DUCTIO	N	5
	1.1	Purpose	and scope	5
2.	METHO	DOLOG	BY AND DATA	5
	2.1 2.2	•	readsheet calculations Risk Model Bird Data Turbine and Array Data Collision Calculations	5 5 7
	2.3		I Biological Removal	
3.				
J.	3.1 3.2	Estimate	ed Annual Mortality of Grey-faced buzzard I Biological Removal of Grey-faced buzzard	12
4.	SUMM			14
	4.1	•	ing Estimated Annual Mortality and Potential Biological Removal of Grey-faced	14
5.	DEEED			
Table Table Table	2: VP S 3: Turbi	data use urvey Da ne array	d within CRMata for Each Arrayr data used within CRMata specifications used within CRM	6 8
			ion of a Grey-faced buzzard with a turbine	
Table Table Table Table	7: Estim 8: Estim 9: Collis 10: Pote	nated An nated An sion Risk ential Bio	culation of bird occupancy at Ban Dakdonna array	13 13 13
List o	of Figure	es		
Figure	e 1: Loca	ations of	arrays and VPs within the arrays Error! Bookmark not define	ned.
Acro	nyms ar	nd Abbre	eviations	
CRH		Col	llision risk height	

CRH Collision risk height
CRM Collision risk model

NatureScot Scotland's nature agency
PBR Potential biological removal
RPM Revolutions per minute

VP Vantage point

WTG Wind turbine generator

Project No.:

1. INTRODUCTION

1.1 Purpose and scope

This report follows from the Monsoon Wind Power Project, Sekong and Attapue Provinces, Lao PDR - Collision Risk Approach report and contains the methods and results of Collision Risk Modelling (CRM) and Potential Biological Removal (PBR) calculations, specifically in regards to the Grey-faced buzzard (*Butastur indicus*).

Grey-faced buzzard was chosen as a species of interest for this modelling based on analysis of datasheets and reports from Dr Santi Xayyasith and his bird survey team. During vantage point (VP) surveys it was encountered at 11 VPs of a total 14 and assessed to have been flying at collision risk height (CRH) for a total of 2190 seconds at 8 VPs within areas of proposed wind turbine generator (WTG) arrays.

To assess the potential impact of the Monsoon Wind Power Project on the Grey-faced buzzard population, collision risk modelling to estimate annual mortality as a result of the project was undertaken following the Band onshore model outlined in the Wind farm impacts on birds - Calculating a theoretical collision risk assuming no avoiding action guidance note (NatureScot, 2000) and a potential biological removal calculation originally developed for marine mammals (Wade, 1998) and since adopted for estimating sustainable levels of bird mortality (Dillingham and Fletcher, 2008) was undertaken.

Estimated annual mortality was calculated at each of the 6 individual turbine arrays and aggregated to give a total overall estimated annual mortality for the project.

2. METHODOLOGY AND DATA

2.1 Excel spreadsheet calculations

All calculations were made on an excel spreadsheet and rounded to either 1, 2 or 3 decimal places in this report. As such text in figures may not exactly equate to the detailed spreadsheet numbers, due to rounding.

2.2 Collision Risk Model

To estimate annual mortality, the collision risk model uses the Band two stage calculation. The calculation first assesses the probability of a bird being hit whilst flying through the rotors, and then secondly applies this probability to the annual number of birds transiting the rotors within a windfarm array. Data used in the model includes bird morphological measurements and physical turbine parameters. Where this data is unknown or in a range, in order to provide a conservative estimate, the 'worst case' numbers are chosen or a reasonable assumption based on similar data is made.

2.2.1 Bird Data

Grey-faced buzzard are a migratory species and they are assumed to have presence for 5 months of the year between November to March, based on Vantage Point data, a total of 151 days. Available daylight hours during the months the grey-faced buzzard is present within the project site averaged 11.55 per day (Timeanddate.com, 2022). As a diurnal species roosting at night this value was used in the model as the hours per day birds were present and flying. Physically grey-faced buzzards are 41-48cm long with a wingspan of 101-110cm (Ferguson-Lees & Christie, 2001), to obtain 'worst case' results 48cm and 110cm were the values used within the model. Very little is known about their flight speed and there is no data available. The 12.5m/s flight speed data of the Harris Hawk (*Parabuteo*

www.erm.com Version: Draft 0.02 Project No.:

unicinctus) is used within the model as a proxy (AZ Animals, 2022), this choice is due to similarity of physical size and behaviour of both species. Within the model there is an option to select flapping or gliding flight type, flapping was chosen as a 'worst case' and due to observed behaviour of raptors interacting/avoiding wind turbines. Grey-faced buzzard avoidance rates with wind turbines are unknown, NatureScot guidance shows raptor avoidance between 95-99% depending on species, as such 95% avoidance rate was chosen as a worst case and applied to the overall estimated annual mortality. These parameters as used in the model are shown in table 1.

Data from Dr Santi Xayyasith's VP datasheets is summarised in table 2 and locations in figure 1. Data from VPs 9 and 10 are not used within the model as these VPs are within an area for a High Voltage cable with no turbines and therefore no turbine collision risk. The single below collision risk height flight recorded from VP 14 in June is likely to be either a species mis-identification or an aberrant record of a wandering none (or failed) breeder. As a consequence of this and the flight being below collision risk height it has been excluded from analysis. The remaining VP data was separated according to the relevant array and was used to calculate risk for each individual array where greyfaced buzzard was recorded.

Table 1: Bird data used within CRM

Bird Data	Value
Length (metres)	0.48
Wingspan (metres)	1.1
Flight speed (metres/sec)	12.5*
Days per year bird present (days)	151
Hours per day bird present (hours)	11.55
Avoidance rate (%)	95%

^{*}Proxy value from Harris Hawk

Table 2: VP Survey Data for Each Array

VP	Array	Total Time Surveyed (hours)	Area Visible from VP (hectare)	Hectare hours (time x area)	Total Flight time observe d (seconds	Flight time observe d 0-30m (seconds	Flight time observe d 30- 150m (seconds)	Flight time observe d >150m (seconds	Data used in CRM calculati ons (Yes/No)
1	East Central Array	120	628.5	75420	0	0	0	0	Yes
2	East Central Array	120	628.5	75420	484	0	330	135	Yes
3	East Central Array	120	628.5	75420	90	60	30	0	Yes
4	East Central Array	120	628.5	75420	330	135	195	0	Yes
5	South West Array	120	628.5	75420	390	0	345	45	Yes
6	Ban Dakdonna Array	120	628.5	75420	390	195	195	0	Yes

7	South West Array	120	628.5	75420	150	105	45	0	Yes
8	South West Array	120	628.5	75420	0	0	0	0	Yes
9	HV Line	120	628.5	75420	720	45	615	60	No
10	HV Line	120	628.5	75420	300	0	0	300	No
11	Ban Dakdonna Array	120	628.5	75420	0	0	0	0	Yes
12	Dak Cheung village Array	108	628.5	67878	360	105	255	0	Yes
13	North West Array	108	628.5	67878	585	405	180	0	Yes
14	Southernmo st Array	108	628.5	67878	30	30	0	0	No



Figure 1: Locations of the arrays and VPs

2.2.2 **Turbine and Array Data**

Designs for the project show 155 total turbines split between 6 arrays, the largest array has 44 turbines and the smallest array has 7 turbines. A 500m buffer was created around each turbine in each array in order to calculate total array area as shown in table 3. There are two different turbine designs within the project and parameters used within the model for these turbines were taken from the technical specifications for the GW165-4.0MW and GW155-4.5MW (see table 4). Both turbine designs have 95% availability (aka proportion of time running), 110m hub height above ground level,

Project No.:

and despite being variable pitch by design for the purposes of the CRM they were both assumed to operate at 10 degrees' blade pitch. A collision risk height correction factor was calculated for both turbines to scale up collected survey data from a survey assumed 30m to 150m collision risk height to fit the design collision risk height (27.5m to 192.5m for the GW165-4.0MW and 32.5m to 187.5m for the GW155-4.5MW). The correction factor is calculated by taking the actual size of the turbine collision risk zone (165m for the GW165-4.0MW and 155m for the GW155-4.5MW) and dividing it by the size of the VP survey assumed collision risk zone (120m).

Table 3: Turbine array data used within CRM

Array	Number of GW165 – 4.0MW	Number of GW155 – 4.5MW	Number of Total Turbines	Array area (Hectares)
Ban Dakdonna Array	34	3	37	1889.72
Dak Cheung village Array	7	0	7	394.15
East Central Array	34	10	44	2108.36
North West Array	17	0	17	782.00
South West Array	34	7	41	2195.21
Southernmost Array	9	0	9	409.99
Total	135	20	155	7779.44

Table 4: Turbine technical specifications used within CRM

Parameter	GW165 – 4.0MW	GW155 – 4.5MW
Total number used in project	135	20
Rotor diameter (metres)	165	155
Rotor blades	3	3
Hub height (metres)	110	110
Minimum tip height above ground level (metres)	27.5	32.5
Maximum tip height above ground level (metres)	192.5	187.5
Maximum blade width (metres)	2.8	4.8
Blade pitch (degrees)	10*	10*
Maximum rated RPM	10.5	9.5
Availability (%)	95%	95%
Collision risk height correction factor**	1.375	1.292

^{*}Assumed value for CRM, turbine specifications show variable pitch

^{**}VP survey data was collected assuming a collision risk zone between 30m to 150m, this correction factor scales the data up to match actual turbine parameters

2.2.3 Collision Calculations

2.2.3.1 First Stage - Risk of Collision

The first stage of the CRM calculation uses NatureScot's 'Calculation of collision risk for bird passing through rotor area' spreadsheet (NatureScot, 2000). Inputting turbine and bird parameters yields an upwind, downwind and average collision risk.

Bird length was set as 0.48m and wingspan as 1.1m, with 12.5m/sec flight speed with flapping set as the flight type.

Table 5 shows the parameters used for each turbine design during this first stage of the calculation and the results. Rotation period is defined as time taken for a single rotation and was calculated using turbine maximum rated RPM.

For the GW165-4.0MW turbine average Collision Risk was to 4.02% after 95% wind turbine availability was applied.

For the GW155-4.5MW turbine average Collision Risk was to 5.43% after 95% wind turbine availability was applied.

Table 5: Risk of Collision of a Grey-faced buzzard with a turbine

Parameter	GW165 – 4.0MW	GW155 – 4.5 M W
Collision risk factoring in turbine availability (%)	4.02	5.43
Collision risk (%)	4.23	5.72
Number of blades	3	3
Maximum width of blade (m)	2.8	4.8
Pitch (degrees)	10	10
Bird length (m)	0.48	0.48
Bird wingspan (m)	1.1	1.1
Flapping (0) or gliding (1)	Flapping (0)	Flapping (0)
Bird speed (m/sec)	12.5	12.5
Rotor diameter (m)	165	155
Rotation period (sec)	5.71	6.32

2.2.3.2 Second Stage - Number of transits through rotors

To inform the second stage of the modelling the following calculations were made for each set of turbines at each individual array:

Flight risk volume

This is defined as the flight risk volume is equal to the maximum height of the rotor (m) multiplied by the area of the array (ha) multiplied by 10,000.

The maximum height of the rotor is taken from the technical specifications as in table 4. The area of the array was the total area of the array divided by the total number of turbines of both types, multiplied by number of the type being calculated as in table 3 (example below). 10,000 is used to convert hectares to metres so the result of the calculation is expressed as metres3.

- For example, GW165-4.0MW at Ban Dakdonna array
 - Maximum height: 187.5m
 - Area of the array: 1889.72ha ÷ 37 total turbines × 34 GW165-4.0MW turbines = 1736.5ha
 - Flight risk volume: 3342764749m³ = 187.5m × (1736.5ha × 10000)

Combined rotor swept volume

The swept volume is equal to the number of wind turbines multiplied πR^2 multiplied by the maximum width of the rotor added to the length of the bird.

The number of the type of wind turbine being calculated in each array is seen in table 3. The radius of each turbine is half the rotor diameter seen in table 4. The maximum width of the blade is seen in table 4 also and the length of the bird is seen in table 1.

- For example, GW165-4.0MW at Ban Dakdonna array
 - Number of GW165-4.0MW turbines in array: 34
 - Radius: $165m \div 2 = 82.5m$
 - Maximum width of the blade added to length of the bird: 2.8m + 0.48m = 3.28m
 - Combined rotor swept volume: 2384572.497m³ = $34 \times \pi 82.5^2 \times 3.28$

Bird occupancy

Bird occupancy is equal to the number of birds within the array at risk height multiplied by time spent flying in flight risk volume within 1 year.

To calculate the number of birds within the array at risk height from the VP survey data, the total time flight at risk height in hours is divided by the total hectare hours and the result is then multiplied by the total array area in hectares. This gives activity at surveyed risk height across the site. Activity at risk height is then multiplied by collision risk height correction factor for the turbines being calculated (as explained in section 2.2.2 and seen in table 4), giving an adjusted activity at risk height. Adjusted activity at risk height is then multiplied by hours per day that the bird is present on site and days per year the bird is present on site (see table 1) to give bird occupancy.

- For example (see table 6), GW165-4.0MW at Ban Dakdonna array
 - Surveyed activity at risk height: (0.054hours ÷ 150840hectare-hours) × 1889.72hectares = 0.000678599 per hour
 - Adjusted activity at risk height: 0.000678599 × 1.375 = 0.000933074
 - Bird occupancy: $1.627 \text{hrs/yr} = 0.000933074 \times 11.55 \times 151$

Table 6: Example calculation of bird occupancy at Ban Dakdonna array

VP	Array	Total Time Surveyed (hours)	Area Visible from VP (hectare)	Hectare hours (time x area)	Flight time observed 30-150m (hours)
6	Ban Dakdonna Array	120	628.5	75420	0.054
11	Ban Dakdonna Array	120	628.5	75420	0

Project No.:

Total	Total	240	1257	150840	0.054

Bird occupancy of rotor swept volume

The bird occupancy of rotor swept volume is bird occupancy multiplied by combined rotor swept volume divided by flight risk volume.

Bird occupancy, combined rotor swept volume and flight risk volume have all previously been calculated, there is a multiplication of 3600 to convert the result from hours to seconds.

- For example, GW165-4.0MW at Ban Dakdonna array
 - Bird occupancy of rotor swept volume: $4.179 = 1.627 hrs/yr \times (2384572.497 m^3 \div 3342764749 m^3) \times 3600$

Bird transit time through rotor

Bird transit time taken is the seconds it takes for a bird to pass through the length of the max rotor width plus bird length.

Using maximum blade width (see table 4), bird length and bird speed (see table 5), it is calculated by adding bird length to blade width and dividing by bird speed.

- For example, GW165-4.0MW at Ban Dakdonna array
 - Bird transit time through rotor: 0.2624sec = (2.8m + 0.48m) ÷ 12.5 m/sec

Number of transits through rotors

The number of transits through the rotors is the number of bird expected to fly through the rotors in a year. It is calculated by taking the bird occupancy of the swept rotor volume and dividing it by the bird transit time.

- For example, GW165-4.0MW at Ban Dakdonna array
 - Number of transits through rotors: 15.926 = 4.179 ÷ 0.2624

2.2.3.3 Estimated annual number of collisions assuming no avoidance

Once the above stage one and two calculations are concluded to calculate collision risk with no avoidance the number of transits through rotors in a year is multiplied by the risk of collision factoring in turbine availability (see section 2.2.3.1 and table 5). For the purposes of the model it is assumed all collisions are fatal.

- For example, GW165-4.0MW at Ban Dakdonna array
 - Annual estimated collision risk with no avoidance: 0.64 = 15.926 × 4.02%

This value is then added to the value obtained for the other turbine design in that array, and summed for all arrays to give an overall estimated annual number of collisions assuming no avoidance. Avoidance rates as deemed suitable can be applied to this number to get an estimated annual mortality, for this CRM 95% has been chosen as a worst case for raptor avoidance.

2.3 Potential Biological Removal

To calculated PBR the Dillingham and Fletcher (2008) calculation was used.

$$PBR = N_{min} \times \frac{R_{max}}{2} \times F_R$$

www.erm.com Version: Draft 0.02 Project No.:

Client: IEAD

0598121

$$N_{min} = \hat{N}e^{(Z_pCV_{\hat{N}})}$$

$$R_{max} = \lambda_{max} - 1$$

$$\lambda_{max} = \frac{(s\alpha - s + \alpha + 1) + \sqrt{(s - s\alpha - \alpha - 1)^2 - 4s\alpha^2}}{2\alpha}$$

This calculation requires input of:

- Estimated population size (individuals) Ñ
- Recovery factor (0.1-1, where appropriate values may be: 1.0 for 'least concern' species population increasing or stable. 0.5 for 'least concern' species population decreasing. 0.3 for 'near threatened', and 0.1 for all threatened species) F_r
- Adult survival (0.1-1) s
- Age at first reproduction (years) α
- Z_p was set at -0.842 and CV_N was set at 10% following Dillingham and Fletcher (2008) guidance.

For this assessment of Grey-faced buzzard the following values were used for estimated population. 100,000 individuals as estimated (Ferguson-Lees & Christie, 2001), 50,000 individuals as an assumed new potential number due to population decline, and a worst case scenario of 10,000 individuals at which threshold status on the IUCN Red List may change from Least Concern to Near Threatened. These population numbers were selected as little is known about the true Grey-faced buzzard total population size. The population is generally thought to be decreasing in size due to habitat degradation and loss among other threats (BirdLife International, 2022).

Recovery factor was set as 0.5 for the 100,000 and 50,000 populations, and at 0.3 for the 10,000 as a worst case.

Age at first reproduction was assumed to be 3 years as a worst case, based on a generation length of 5.05 years (BirdLife International, 2022), this also matches with the proxy species of Common Buzzard (*Buteo buteo*).

Adult survival was unknown, for the purposes of the calculation Common Buzzard was chosen as a proxy species with an adult survival of 0.9 (BTO BirdFacts, 2022).

3. RESULTS

3.1 Estimated Annual Mortality of Grey-faced buzzard

Following all the calculations detailed in section 2.2.3 based on parameters and data contained in section 2.2 yields the results shown in table 7. To enable other avoidance rates to be applied table 8 contains estimated annual mortality with 0% avoidance.

The overall estimated annual mortality with 95% avoidance of Grey-faced buzzard for the Monsoon Wind Power Project is 0.335 birds per year. Another way to express this is 1 expected Grey-faced buzzard mortality every 3 years. The lowest mortality is expected in the Southernmost array with 0 as during the VP surveys no Grey-faced buzzard were recorded at risk height in this area. The highest mortality is expected in the East Central Array with 0.116, likely due to it having the highest number of turbines of all the arrays.

www.erm.com Version: Draft 0.02 Project No.: 0598121 Client: IEAD

After factoring in turbine parameters and total percentage on time, the GW155-4.5MW turbine has a slightly higher risk of collision at 5.43% than the GW165-4.0MW with 4.02% (shown in table 9), this is likely due to wider maximum width of blade at 4.8m for the GW155-4.5MW compared to the 2.8m of the GW165-4.0MW turbine.

Within arrays with both turbines there is slightly more expected annual mortality assigned to the GW155-4.5MW than the GW165-4.0MW, due to the wider maximum blade having a larger percentage risk of collision. Overall the GW165-4.0MW has more estimated annual mortality, this is likely due to there being 135 of these turbines compared to only 20 of the GW155-4.5MW.

Table 7: Estimated Annual Mortality – 95% Avoidance

Array	Total Estimated Annual Mortality 95% Avoidance	Estimated Annual Mortality 95% Avoidance GW165 – 4.0MW	Estimated Annual Mortality 95% Avoidance GW155 – 4.5MW
Ban Dakdonna Array	0.069	0.032	0.037
Dak Cheung village Array	0.018	0.018	-
East Central Array	0.116	0.054	0.062
North West Array	0.030	0.030	-
South West Array	0.102	0.047	0.054
Southernmost Array	0.000	0.000	0.000
Total	0.335	0.181	0.154

Table 8: Estimated Annual Mortality – 0% Avoidance

Array	Total Estimated Annual Mortality 0% Avoidance	Estimated Annual Mortality 0% Avoidance GW165 – 4.0MW	Estimated Annual Mortality 0% Avoidance GW155 – 4.5MW
Ban Dakdonna Array	1.376	0.640	0.736
Dak Cheung village Array	0.352	0.352	-
East Central Array	2.329	1.0827	1.246
North West Array	0.603	0.603	-
South West Array	2.033	0.945	1.088
Southernmost Array	0	0	0
Total	6.693	3.622	3.071

Table 9: Collision Risk Percentage turbine comparison

Collision Risk %	GW165 – 4.0MW	GW155 – 4.5MW
Collision risk factoring in turbine availability (%)	4.02	5.43
Collision risk (%)	4.23	5.72

Project No.:

3.2 Potential Biological Removal of Grey-faced buzzard

The results of the calculations for PBR are shown in table 10. The worst case 10,000 individual population assumption indicates a maximum removal from the global population of 210 Grey-faced buzzard per annum before significant population effects occur. The middle case 50,000 gives a PBR of 1750 per annum. The 100,000 estimate allows for non-natural mortality of 3499 individuals per annum.

Table 10: Potential Biological Removal for different estimated Grey-face buzzard populations

Population Estimate	100,000 individuals 50,000 individuals		10,000 individuals	
λmax	1.152	1.152	1.152	
Rmax	0.152	0.152	0.152	
Nmin	91924.74	45962.37	9192.47	
Recovery factor	0.5	0.5	0.3	
PBR	3499	1750	210	

4. SUMMARY

4.1 Interpreting Estimated Annual Mortality and Potential Biological Removal of Grey-faced buzzard

The results within section 3.1 and 3.2 can be utilised together to show the overall impact the Monsoon Wind Power Project is likely to have on the global population of Grey-faced buzzard. Table 11 shows percentage of PBR estimated to be caused by this project.

In the worst case scenario of 10,000 individuals the project is likely to cause 0.16% of the total annual global non-natural mortalities that could occur before significant negative impacts on the global population occur.

In the middle case 50,000 individuals the project is likely to cause 0.019% of the total annual global non-natural mortalities that could occur before significant negative impacts on the global population occur.

In the 100,000 individuals estimate the project is likely to cause 0.009% of the total annual global non-natural mortalities that could occur before significant negative impacts on the global population occur.

Table 11: Impacts of Estimated Annual Mortality and Potential Biological Removal

Population Estimate	100,000 individuals	50,000 individuals	10,000 individuals 0.335	
Annual Estimated Mortality – 95% avoidance	0.335	0.335		
PBR	3499	1750	210	
Percentage of PBR used by Monsoon Wind Project	0.009%	0.019%	0.16%	

5. REFERENCES

AZ Animals. 2022. *Harris Hawk*. [online] Available at: https://a-z-animals.com/animals/harris-hawk/ [Accessed 14 February 2022].

BirdLife International, 2021. *Butastur indicus. The IUCN Red List of Threatened Species 2021:* e.T22695726A202433645. Available at: https://dx.doi.org/10.2305/IUCN.UK.2021-3.RLTS.T22695726A202433645.en [Accessed 14 February 2022]

BirdLife International, 2022. *Species factsheet: Butastur indicus*. Available at: http://datazone.birdlife.org/species/factsheet/22695726 [Accessed 14 February 2022]

BTO BirdFacts, 2022. *BTO BirdFacts | Buzzard*. [online] Available at: https://app.bto.org/birdfacts/results/bob2870.htm [Accessed 14 February 2022].

Dillingham, P.W. and Fletcher, D. 2008. Estimating the ability of birds to sustain additional human caused mortalities using a simple decision rule and allometric relationships. Biological Conservation. 141: 1783-1792.

Ferguson-Lees, J., and D. A. Christie. 2001. Raptors of the World. Christopher Helm, London, UK.

NatureScot. 2000. Wind farm impacts on birds - Calculating a theoretical collision risk assuming no avoiding action. [online] Available at: https://www.nature.scot/doc/wind-farm-impacts-birds-calculating-theoretical-collision-risk-assuming-no-avoiding-action [Accessed 14 February 2022].

Timeanddate.com, 2022. *Sun & moon times today, Pakse, Laos*. [online] Timeanddate.com. Available at: https://www.timeanddate.com/astronomy/laos/pakse> [Accessed 14 February 2022].

Wade, P.R. 1998. Calculating limits to the allowable human-caused mortality of cetaceans and pinnipeds. Marine Mammal Science 14: 1–37.

www.erm.com Version: Draft 0.02 0598121 Client: IEAD

ERM has over 160 offices across the following countries and territories worldwide

The Netherlands Argentina Australia New Zealand Belgium Norway Brazil Panama Canada Peru Chile Poland China Portugal Colombia Puerto Rico France Romania Russia Germany Ghana Senegal Guyana Singapore Hong Kong South Africa India South Korea Indonesia Spain Ireland Sweden Switzerland Italy Japan Taiwan Kazakhstan Tanzania Thailand Kenya Malaysia UAE UK Mexico Mozambique US Myanmar Vietnam

ERM's London Office

2nd Floor, Exchequer Court 33 St Mary Axe London EC3A 8AA

www.erm.com



THE CRM DISCUSSION DOCUMENTS

www.erm.com Version: 1.0 Project No.: 0598121 Client: Impact Energy Asia Development Limited (IEAD) March 2022

[Double-click to import picture]



Monsoon Wind Power Project, Sekong and Attapue Provinces, Lao PDR

Collision Risk Approach

11 January 2022

Project No.: 0598121



Document details	
Document title	Monsoon Wind Power Project, Sekong and Attapue Provinces, Lao PDR
Document subtitle	Collision Risk Approach
Project No.	0598121
Date	11 January 2022
/ersion	1.0
uthor	Les Hatton
Client Name	Impact Energy Asia Development Limited (IEAD)

Document history

				ERM approva	I to issue	
Version	Revision	Author	Reviewed by	Name	Date	Comments
Preliminary version	00	Les Hatton	Les Hatton	Kamonthip Ma-Oon	11.01.2022	-

www.erm.com Version: 1.0 Project No.: 0598121 Client: Impact Energy Asia Development Limited (IEAD)

Signature Page

11 January 2022

Monsoon Wind Power Project, Sekong and Attapue Provinces, Lao PDR

Collision Risk Approach

Kamonthip Ma-oon

Partner

ERM-Siam Co., Ltd.

179 Bangkok City Tower 24th Floor | South Sathorn Road, Thungmahamek, Sathorn, Bangkok 10120 | Thailand |

© Copyright 2022 by ERM Worldwide Group Ltd and/or its affiliates ("ERM"). All rights reserved. No part of this work may be reproduced or transmitted in any form, or by any means, without the prior written permission of ERM.

www.erm.com Version: 1.0 Project No.: 0598121 Client: Impact Energy Asia Development Limited (IEAD)

CONTENTS

1.	INTRO	ODUCTION	2
	1.1	Purpose and scope of this report	2
2.	METHO	HODOLOGY AND DATA	2
	2.1	Vantage Point Surveys	2
		Species Identified 2.1.2 Approach to high value species	
	2.2	Approach to least concern species	5
3.	CONC	CLUSIONS AND RECOMMENDATIONS	6
	3.1 3.2	Summary of the Key Findings	
4.	REFER	RENCES	8
List o	of Table	es	
Table Table Table	2.2	Vantage Point relationship to arrays	4
List o	of Figure	res	
Figure	e 2.1	Vantage Point and Array Locations	3

1. INTRODUCTION

1.1 Purpose and scope of this report

This report outlines the proposed approach to assessing the collision risk to birds, based on a review of the reports and datasheets received from Dr. Santi Xayyasith and his bird survey team. The report identifies the species recorded, their conservation status, level of flight activity, migratory or resident status and occurrence patterns. On the basis of this information, it provides a view on whether further assessment using collision risk modelling would be required.

The report provides information on the survey work undertaken and the methodological approach to survey and assessment.

2. METHODOLOGY AND DATA

2.1 Vantage Point Surveys

Vantage point (VP) surveys were designed according to good international practice, particularly that produced by NatureScot (formerly Scottish Natural Heritage). Given the large and discontinuous area occupied by the arrays, and uncertainties over specific turbine locations, a sampling rather than complete survey approach was adopted. A total of 14 VP's were selected to provide sampling coverage over the habitats associated with the different array areas, including two VP's dedicated to monitoring the flight activity associated with the proposed high voltage (HV) transmission line at the Lao border (VP's 9 and 10).

Table 2.1 Vantage Point relationship to arrays

Location	Vantage Points
East Central Arrays	1a, 3a, 2, 4
South East Array	5, 7a, 8
Ban Dakdonna Array	6, 11
Dak Cheung village Array	12
North West Array	13
Southernmost array	14
HV transmission line	9 & 10

Collision Risk Approach

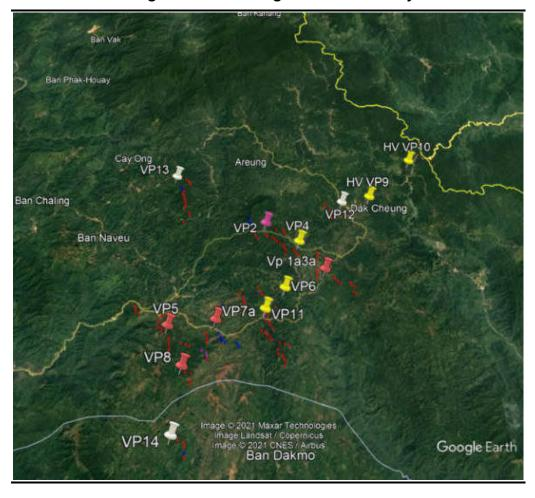


Figure 2.1 **Vantage Point and Array Locations**

Vantage point surveys were planned to have 12 hours survey per VP per month from December 2020 to November 2021 inclusive. Despite the challenges of the terrain, remoteness of location, weather and COVID-19 outbreaks, the survey team completed all the visits to all VP's in every month except April and May, when COVID-19 lockdown restrictions prevented surveys. Total survey time at all VP's was 120 hours, with the exception of VP's 12, 13, and 14 which were added a month after surveys started in response to layout changes, and where survey time was 108 hours.

2.1.1 Species Identified

A total of 24 species (excluding three flights to two unspecified species) were recorded. Table 2.2 lists these in alphabetical order. Of the species recorded, all were raptors, with the exception of two heron species (Chinese Pond Heron and Cinnamon Bittern), a wader (Red-wattled Lapwing) and Greater Hornbill.

All but three of the species recorded were IUCN Least Concern (LC), with two Near Threatened (NT) and one Vulnerable (VU) species recorded.

The majority of species were resident (13), although 11 species were migrants. These proved to be broad front migrants, and there are no Important Bird Areas designated for congregatory or migratory species identified within 50km of the project boundary.

11 January 2022

Collision Risk Approach

Table 2.2 Species recorded during VP surveys

	•	_	•
Species common name	Scientific name	IUCN red list status	Resident/Migratory
Besra	Accipter virgatus	LC	Altitudinal migrant
Black baza	Aviceda leuphotes	LC	Migrant
Black eagle	Ictinaetus malaiensis	LC	Resident
Black-winged kite	Elanus caeruleus	LC	Resident
Changeable hawk-eagle	Nisaetus cirrhatus	LC	Resident
Chinese pond heron	Aredola bacchus	LC	Migrant
Cinnamon bittern	Ixobrychus cinnamomeus	LC	Migrant
Crested goshawk	Accipiter trivirgatus	LC	Resident
Crested serpent eagle	Spilornis cheela	LC	Resident
Eastern buzzard	Buteo japonicas	LC	Migrant
Eurasian kestrel	Falco tinnunculus	LC	Migrant
Eurasian Sparrowhawk	Accipiter nisus	LC	Migrant
Great Hornbill	Buceros bicornis	VU	Resident
Grey-faced Buzzard	Butastur indicus	LC	Migrant
Japanese Sparrowhawk	Accipiter gularis	LC	Migrant
Jerdon's Baza	Aviceda jerdoni	LC	Resident
Mountain Hawk-Eagle	Nisaetus nipalensis	NT	Resident
Northern Goshawk	Accipiter gentilis	LC	Migrant
Oriental Hobby	Falco severus	LC	Resident
Oriental Honey Buzzard	Pernis ptilorhynchus	LC	Resident
Osprey	Pandion haliaetus	LC	Migrant
Red-wattled Lapwing	Vanellus indicus	LC	Resident
Rufous-bellied Eagle	Lophotriorchis kienerii	NT	Resident
Shikra	Accipiter badius	LC	Resident

2.1.2 Approach to high value species

Three species with higher IUCN conservation status were identified during the VP surveys. These were the Great Hornbill (VU), the Mountain Hawk-eagle (NT), and the Rufous-bellied Eagle (NT).

The Great Hornbill was observed once from VP10, an area where the high voltage transmission line to Vietnam will be constructed. A total of 15 seconds at collision risk height was recorded. The species is largely sedentary, favouring unlogged evergreen and mixed deciduous woodland. A collision risk model would conclude, on the basis of the observed activity, that no collision would occur. It's presence in an area where HV transmission lines are proposed would indicate a need for additional mitigation, such as flight diverters, to be considered.

Mountain Hawk-eagle was observed for three flights from VP4 and one flight at VP2, both VP's related to the East Central Arrays. Of these four flights, only that at VP2 had flight activity at collision risk height, with a total of 120 seconds recorded. The collision risk modelling would identify the total aerial density based on the coverage of the four VP's sampling the East Central Arrays, divided by the total survey time. This would give an aerial occupancy rate of 4.41925E-07 (i.e. 0.00000041925). Previous experience of collision risk modelling indicates this level of aerial occupancy would not trigger a meaningful collision risk within the lifetime of the wind farm.

Rufous-bellied eagle was also recorded once at VP4 and once at VP2. Of these two flights 30 seconds was spent at collision risk height at VP2, and none at VP4. Likely collision risk is therefore, as with mountain hawk-eagle, likely to be statistically insignificant.

2.2 Approach to least concern species

All other species recorded were least concern. Table 2.3 indicates the total flight time, at all heights, recorded between December 2020 and November 2021 inclusive. The proportion of flights at collision risk height is much smaller.

Table 2.3 Total all flight time in seconds

Species common name	Altitudinal migrant	Migrant	Resident	Time at CRH
Besra	415			270
Black Baza		120		30
Black Eagle			8262	3450
Black-winged kite			600	300
Changeable Hawk-eagle			72	0
Chinese Pond Heron		90		0
Cinamon Bittern		120		0
Crested Goshawk			1506	465
Crested Serpent Eagle			5105	975
Eastern Buzzard		120		120
Eurasian Kestrel		610		90
Eurasian Sparrowhawk		150		15
Great Hornbill (VU)			135	15
Grey-faced Buzzard		3829		2190
Japanese Sparrowhawk		90		45
Jerdon's Baza			915	450
Mountain Hawk-Eagle (NT)			300	120
Northern Goshawk		82		45
Oriental Hobby			924	375
Oriental Honey Buzzard			2310	1110
Osprey		600		375
Red-wattled Lapwing			30	0
Rufous-bellied Eagle (NT)			180	60
Shikra			1288	180

Of the LC species, no flights at collision risk height were recorded for Chinese Pond Heron, Cinnamon Bittern, Changeable Hawk-eagle, and Red-wattled Lapwing. These have therefore been ruled out from further assessment.

Most migrant species spent less than 375 seconds at collision risk height, and this would not generate sufficient time at collision risk height to have a statistical probability of a collision within the lifetime of the wind farm. Grey-faced Buzzard which was commonly encountered at ten of the fourteen VP's from November through till March, was observed for a total of 2190 seconds at collision risk height. Observation time for the five migration months was 600 hours. Over all the arrays that it occurs, the likelihood of collision is still small, as the total density is likely to be less than 0.0000612

11 January 2022

hectare/hours. The statistical probability of a collision is therefore likely to be very low. The population is not known, but is assumed to exceed 100,000 individuals (Birdlife International 2021), and it has a large area of occupancy. It is therefore highly unlikely that the wind farm would have any population level effect.

Generally, resident birds, by virtue of being present throughout the year, have a larger number of observations. Most are below a thousand seconds at collision risk height, and therefore unlikely to trigger a likely significant collision risk within the life time of the wind farm, and all are from widespread and common populations. Three species have elevated times at collision risk time, most notably Black Eagle (3450 seconds in 1320 hours of observation), Crested Serpent Eagle (975 seconds in 1416 hours of observation), and Oriental Honey Buzzard (1110 seconds in 960 hours of observation).

Black Eagle is widespread within the wind farm, having been recorded at eleven VP's. Actual aerial occupancy is still relatively low (approximately 0.0000127 hectare/hours), however, over all the arrays there is potential for collisions to result in some local reduction in breeding pairs, but this is unlikely to be significant beyond this local scale, given the wide distribution of the species, and a population believed to be in excess of 10,000 individuals within it's extensive range.

Crested Serpent Eagle is even more widespread, having been observed at twelve VP locations. Activity at collision risk height is lower, and therefore the overall likelihood of collision is lower. Some arrays, most notably the East Central Arrays, have higher levels of activity, and the possibility of local effects cannot be excluded. However it is a widespread and common species over much of its range, with a stable population.

Similarly the Oriental honey buzzard is also widespread, being recorded at ten VP's, and has activity at collision risk height very similar to the Crested Serpent Eagle. Risks to this population are slight, as it has an even bigger global range than the two previous species, and may have a population of 100,000-1,000,000 individuals, although the trend is believed to be declining.

3. CONCLUSIONS AND RECOMMENDATIONS

3.1 Summary of the Key Findings

Based on a high level of sampling effort over the different geographical arrays within the proposed Monsoon wind farm there is no significant risk to any higher risk species (NT or VU) recorded during the VP surveys.

All migrant species are IUCN LC, and most record levels of flight at collision risk height that are unlikely to result in a collision risk model indicating a risk of collision within the life time of the wind farm. This is primarily due to the low proportion of collision risk flights in comparison to the survey area and hours of observation. The only migrant with relatively high levels of flight at collision risk height is the Grey-faced Buzzard, and as this still amounts to only 2190 seconds over 1188 hours of observation, the risk of collision remains low. This together with the large and widespread population indicates no population level effect is likely.

Resident birds tend to have higher levels of recorded flight activity, but of these, only three came close to activity levels around or greater than 1000 seconds. None of these three species were likely to exceed anything other than local effects, due to the low statistical likelihood of collision, and widespread and common nature of the populations.

3.2 Conclusion

No higher value species (NT, VU) occur at levels likely to trigger collision risk, and aerial occupancy rates are so low that there is little to no value in running a collision risk model.

This is also largely true for LC species, although the possibility of collisions for species such as Black Eagle cannot be ruled out. However any such effects would only ever be significant, if at all, at the

PROVINCES, LAO PDR Collision Risk Approach

local population level and no significant population level effect is anticipated, given the range and population status of the LC species.

There is some evidence of broad front raptor migration, but all species involved are LC, and again the low levels of likely aerial occupancy indicate a collision risk model would be unlikely to indicate sufficient collisions within the lifetime of the wind farm to threaten the status of such populations. No Important Bird Areas for migration are found within 50km of the proposed wind farm and extensive field observations during the important migration months do not indicate the study area is a significant migratory or congregatory area.

No cumulative impact assessment has been performed, however there are no other wind farms in the Lao area and the spatial separation from transboundary wind farms e.g. in Vietnam, would suggest little, if any, likelihood of cumulative effects with other wind farms.

On this basis it is not proposed to undertake further collision risk modelling, although the data to do so is available should it be required.

4. REFERENCES

BirdLife International. 2016a. *Ictinaetus malaiensis*. *The IUCN Red List of Threatened Species* 2016: e.T22696019A93538909. https://dx.doi.org/10.2305/IUCN.UK.2016-3.RLTS.T22696019A93538909.en. Accessed on 10 January 2022.

BirdLife International. 2016b. *Spilornis cheela*. The IUCN Red List of Threatened Species 2016: e.T22695293A95221642. https://dx.doi.org/10.2305/IUCN.UK.2016-3.RLTS.T22695293A95221642.en. Accessed on 10 January 2022.

BirdLife International. 2021a. *Butastur indicus*. The IUCN Red List of Threatened Species 2021: e.T22695726A202433645. https://dx.doi.org/10.2305/IUCN.UK.2021-3.RLTS.T22695726A202433645.en. Accessed on 10 January 2022.

BirdLife International. 2021b. *Pernis ptilorhynchus*. The IUCN Red List of Threatened Species 2021: e.T22694995A199637824. https://dx.doi.org/10.2305/IUCN.UK.2021-3.RLTS.T22694995A199637824.en. Accessed on 10 January 2022.

Scottish Natural Heritage. March 2017. Recommended bird survey methods to inform impact assessment of onshore wind farms.

ERM has over 160 offices across the following countries and territories worldwide

The Netherlands Argentina Australia New Zealand Belgium Norway Brazil Panama Canada Peru Chile Poland China Portugal Colombia Puerto Rico France Romania Germany Russia Ghana Senegal Guyana Singapore Hong Kong South Africa India South Korea Indonesia Spain Ireland Sweden Switzerland Italy Japan Taiwan Kazakhstan Tanzania Thailand Kenya Malaysia UAE UK Mexico Mozambique US Myanmar Vietnam

ERM-Siam Co., Ltd.

179 Bangkok City Tower 24th Floor, South Sathorn Road, Thungmahamek, Sathorn, Bangkok 10120, Thailand

T: (662) 679 5200

www.erm.com

